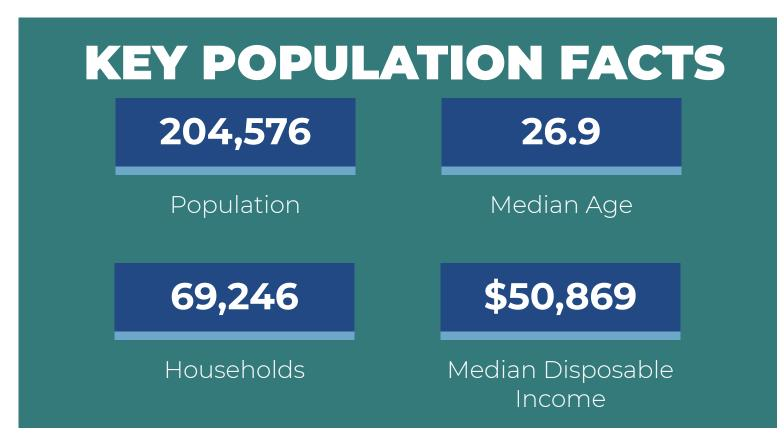
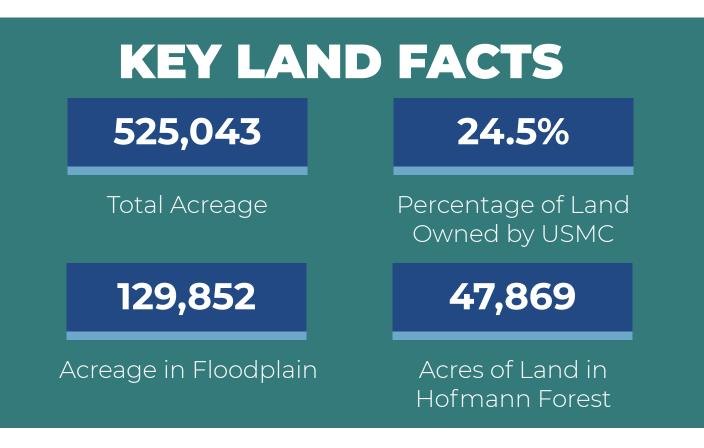
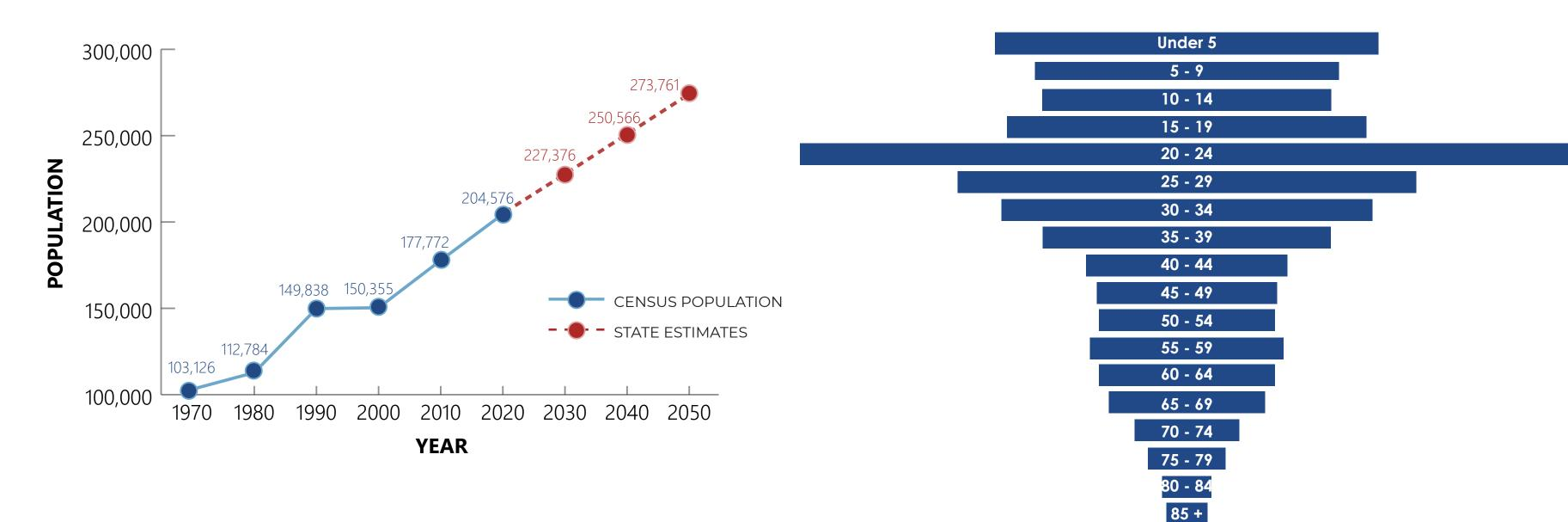
ABOUT THE COUNTY





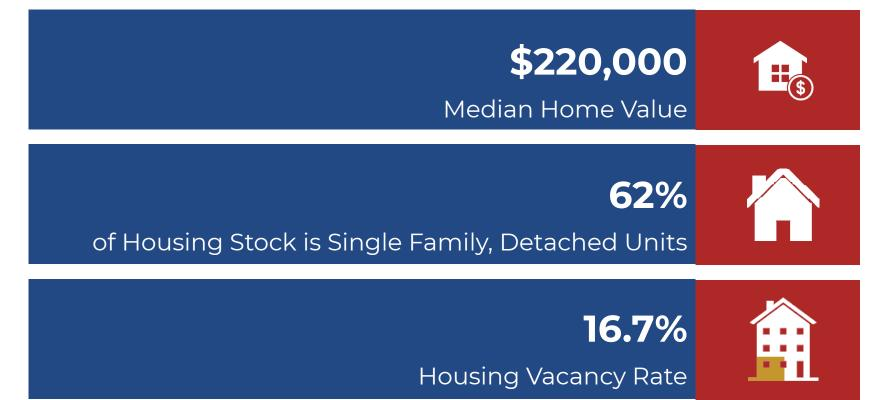
HISTORIC & PROJECTED POPULATION

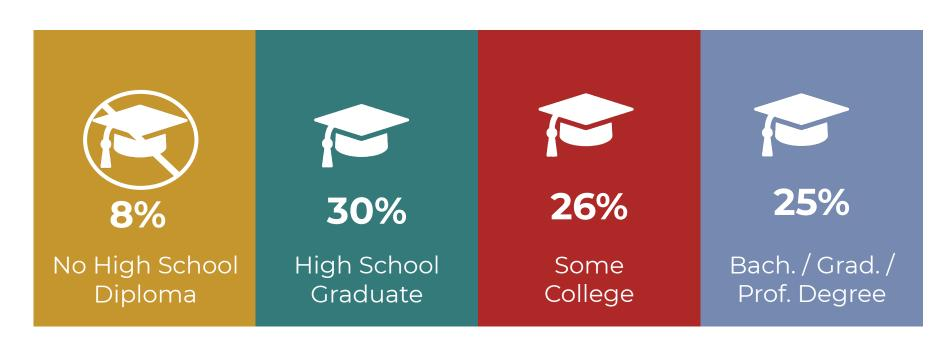




EDUCATION



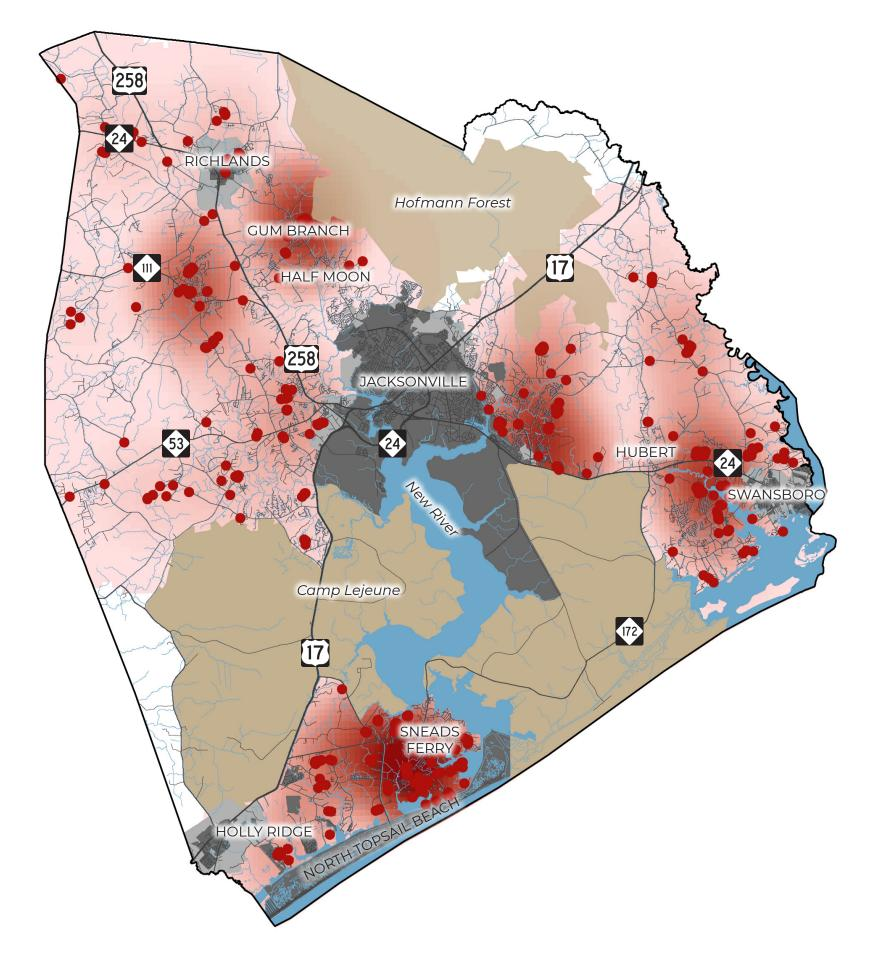


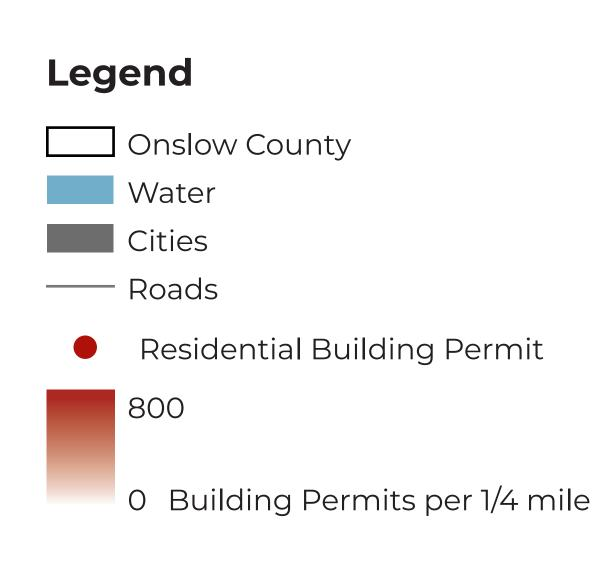




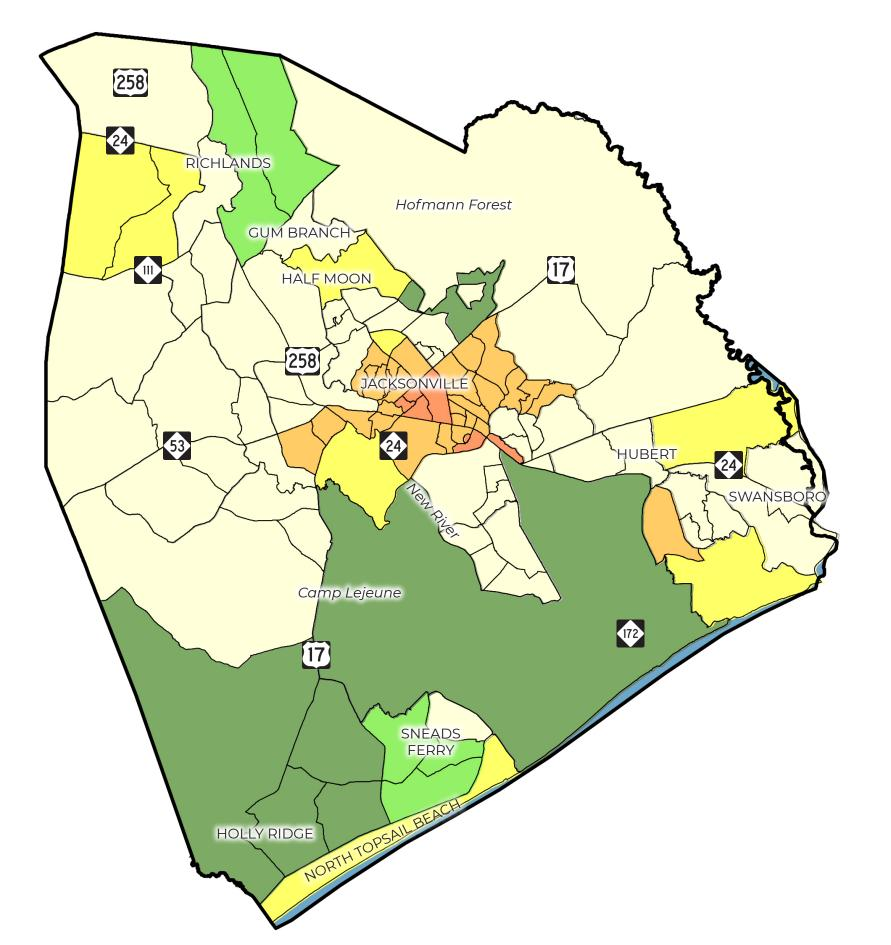
GROWTH

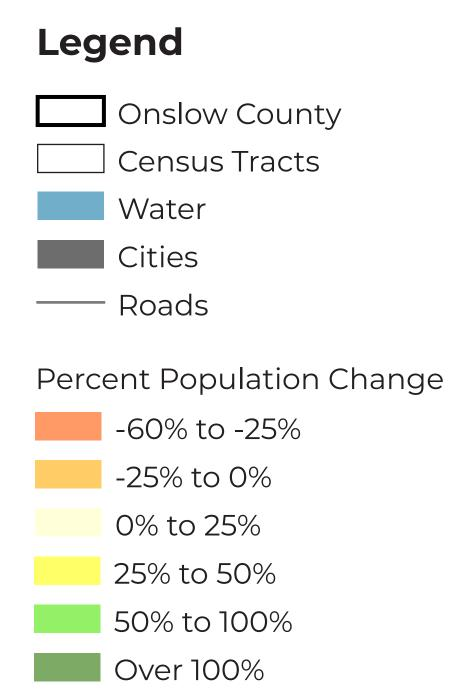
► 2007 - 2020 RESIDENTIAL BUILDING PERMITS ISSUED





► 2010 - 2020 POPULATION CHANGE BY BLOCK GROUP

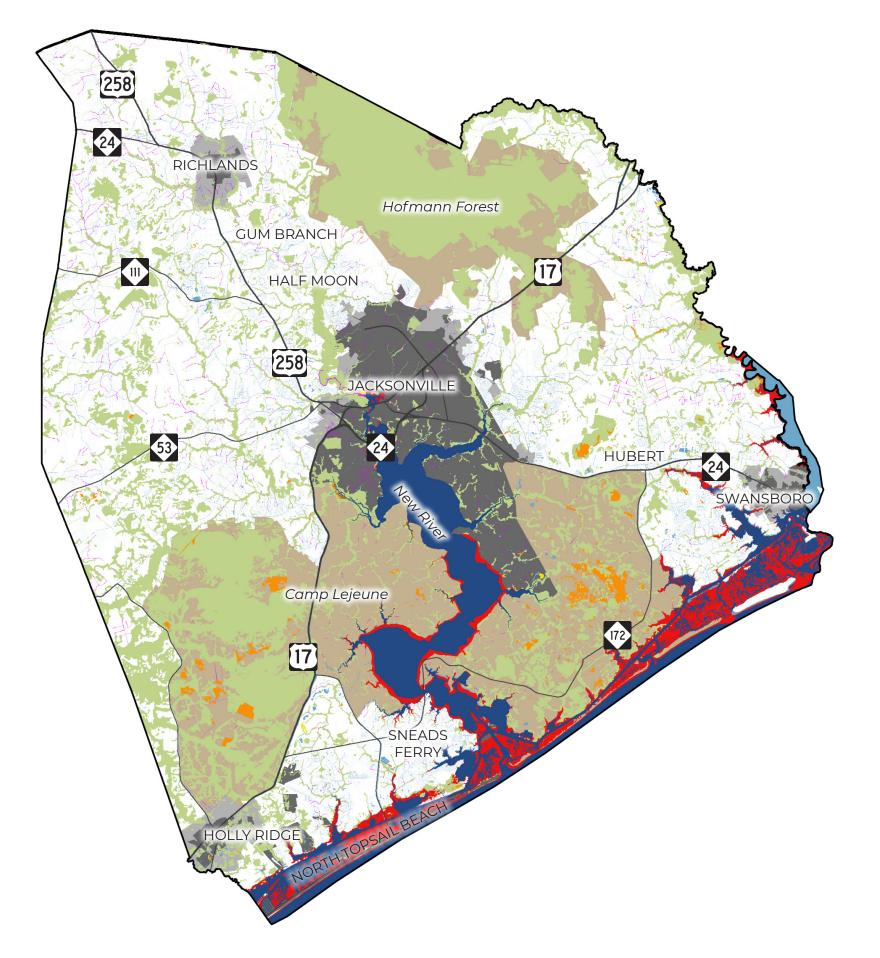


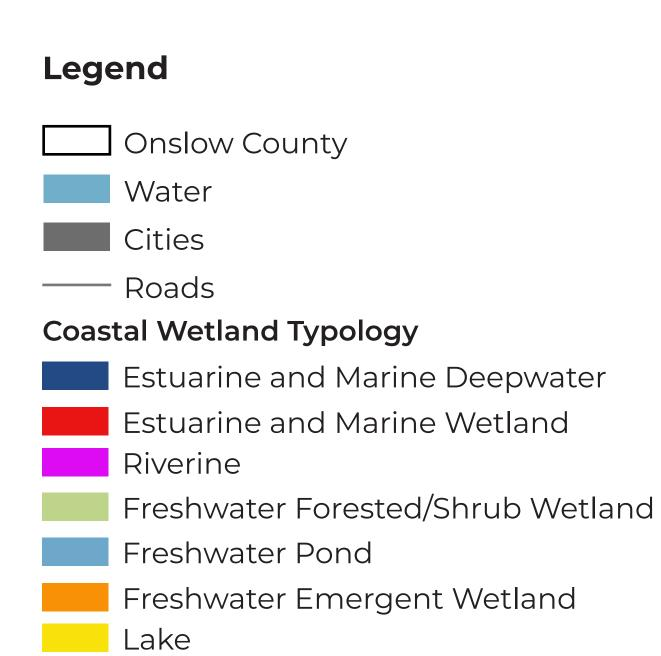




ENVIRONMENT

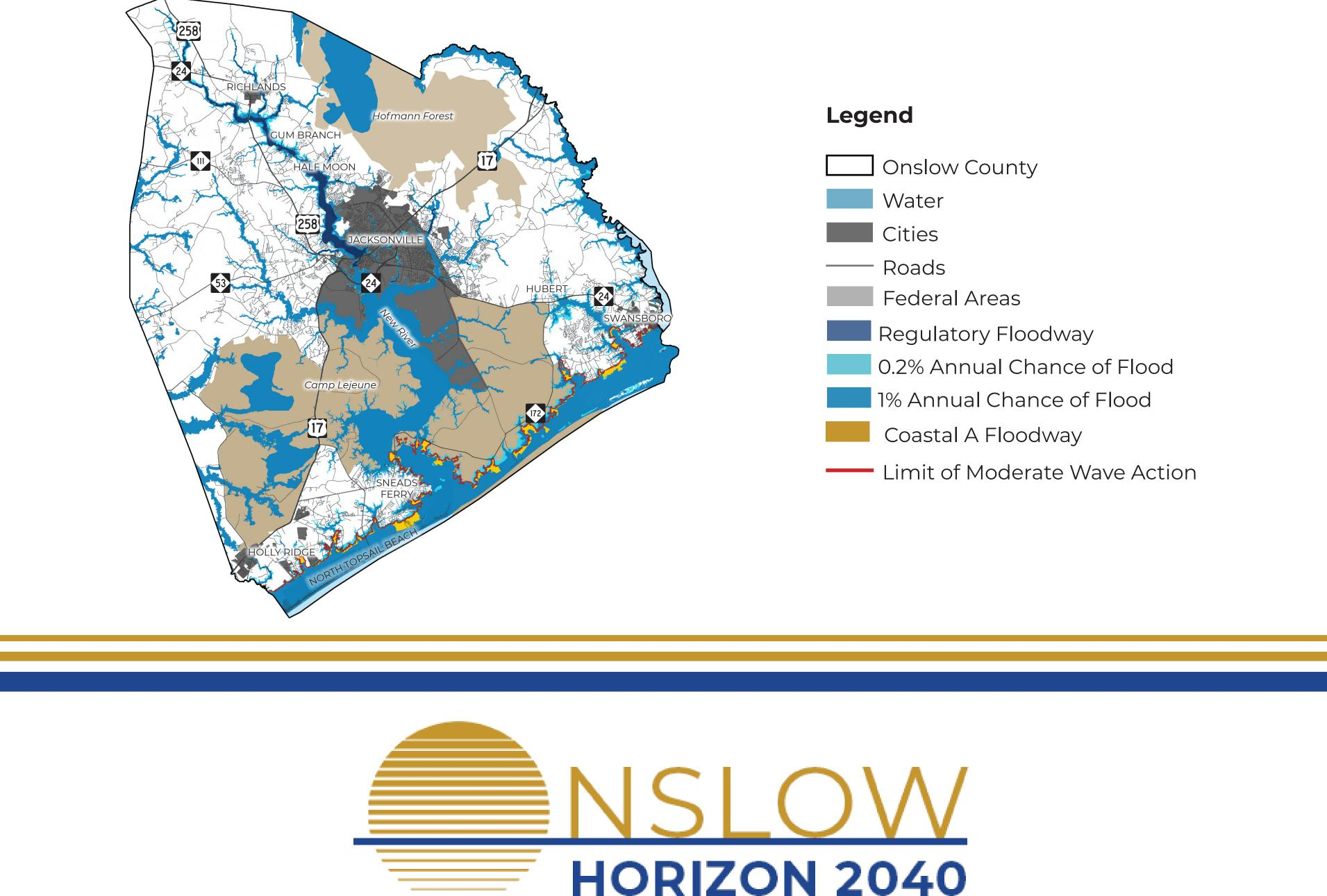
COASTAL WETLANDS

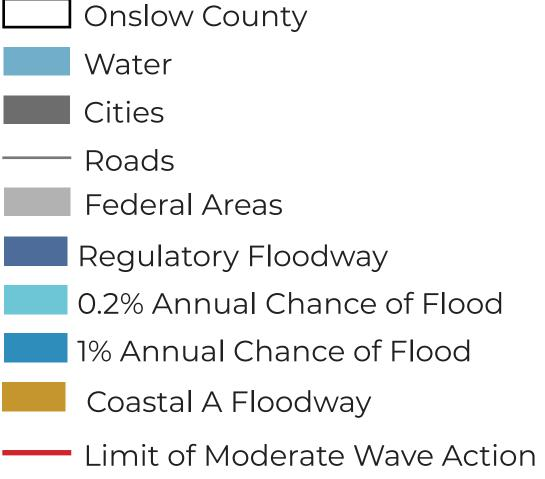






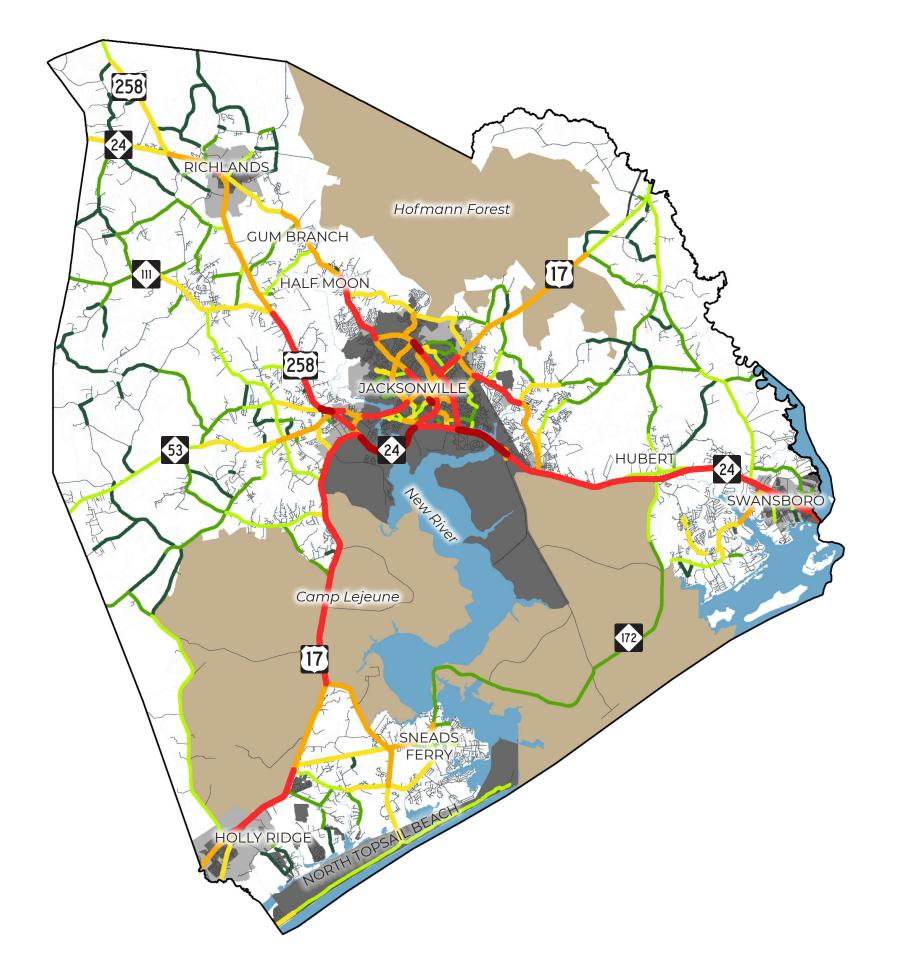
FLOOD HAZARD AREAS

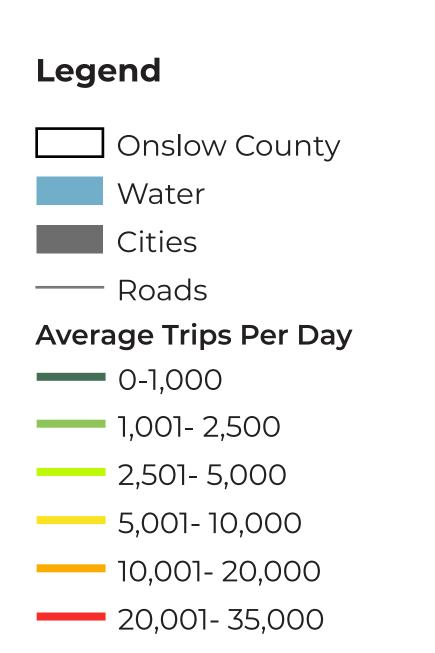




TRANSPORTATION

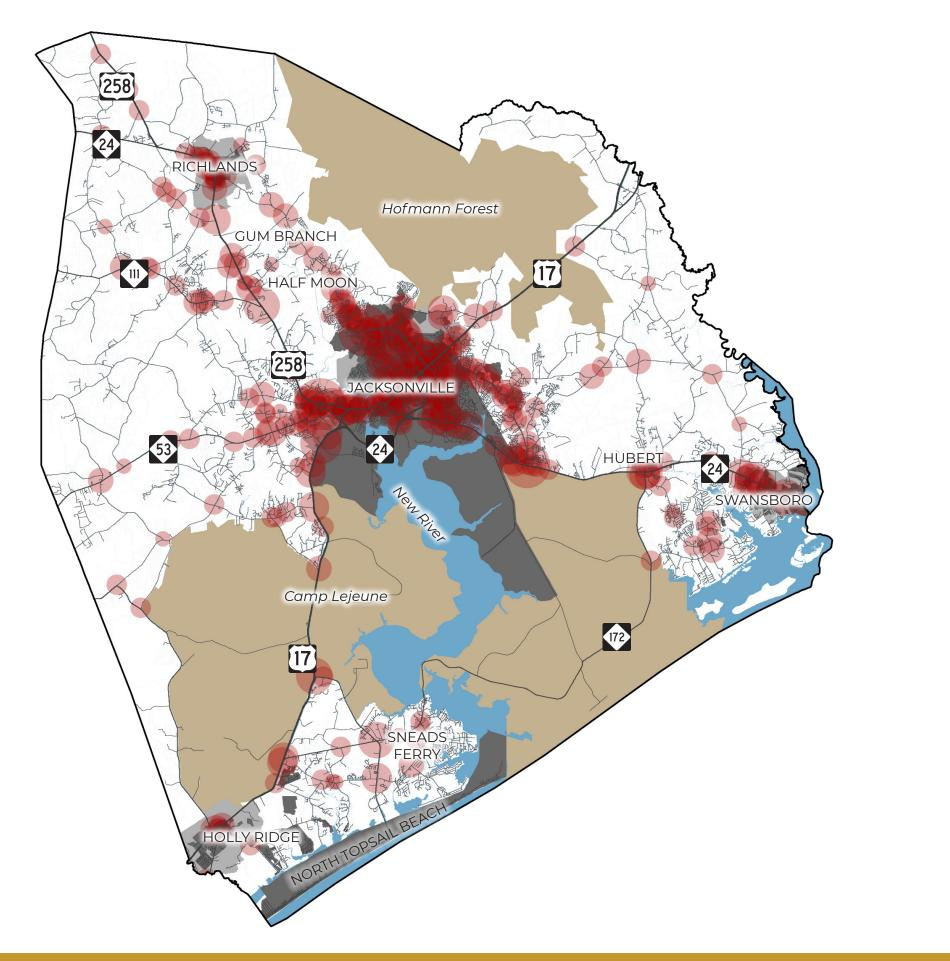
► 2020 AVERAGE DAILY TRAFFIC COUNT

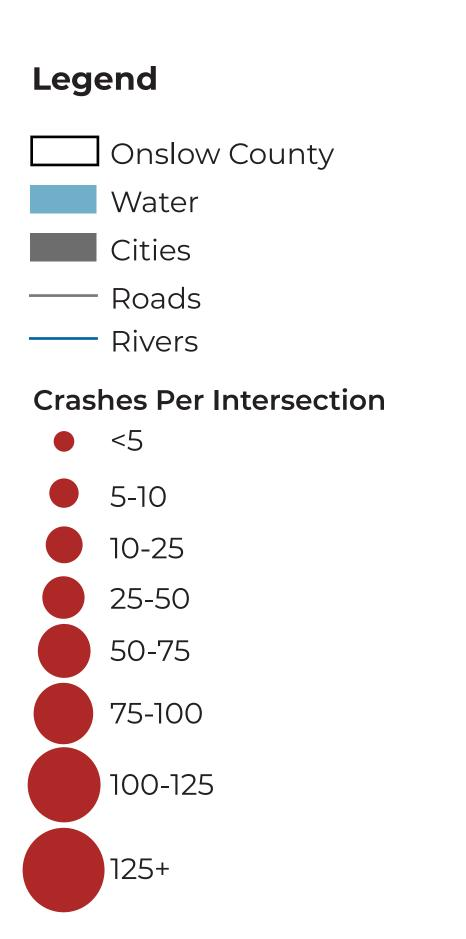




35,001-50,000

VEHICULAR CRASHES BY INTERSECTION (2015 - 2019)

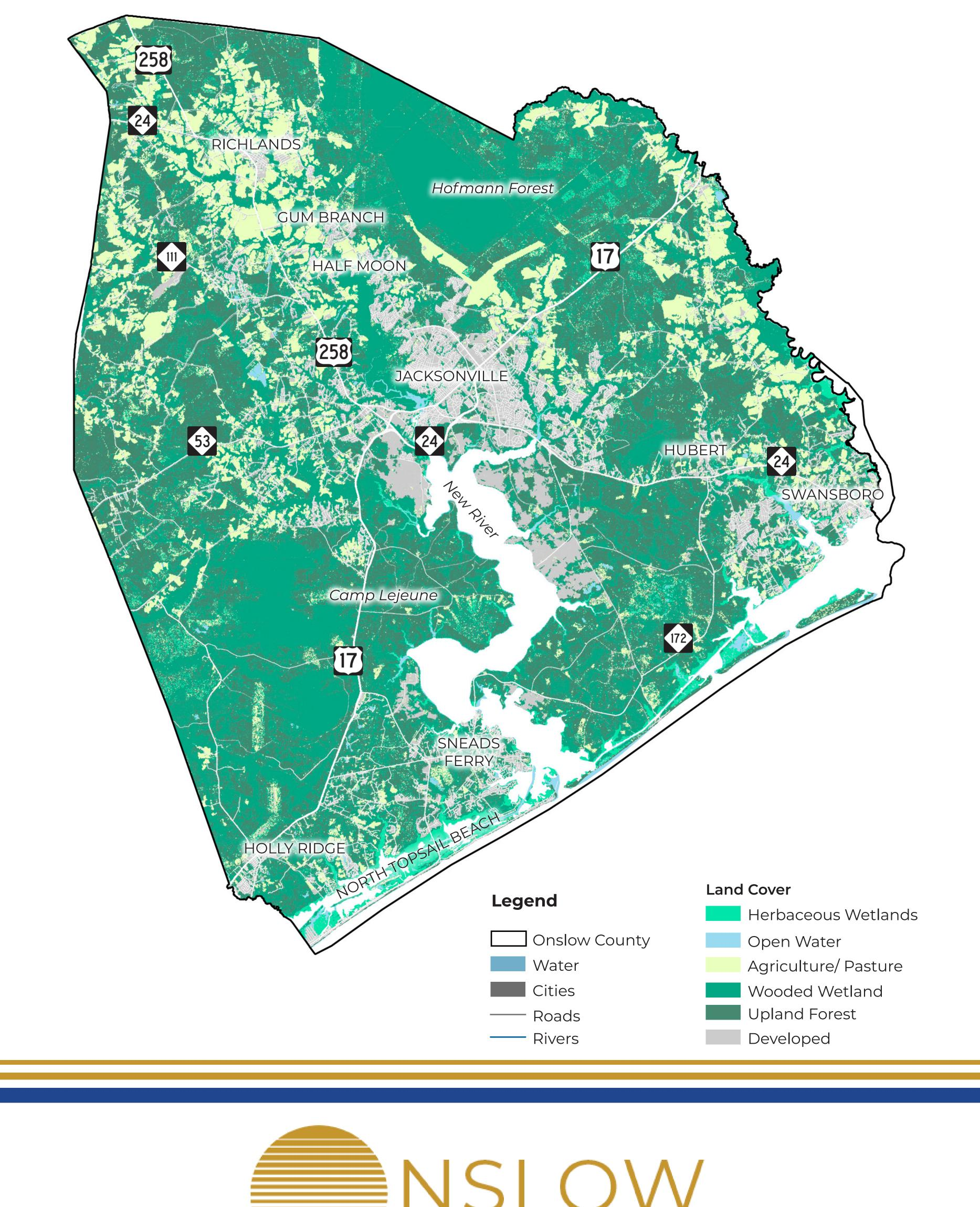






LAND COVER

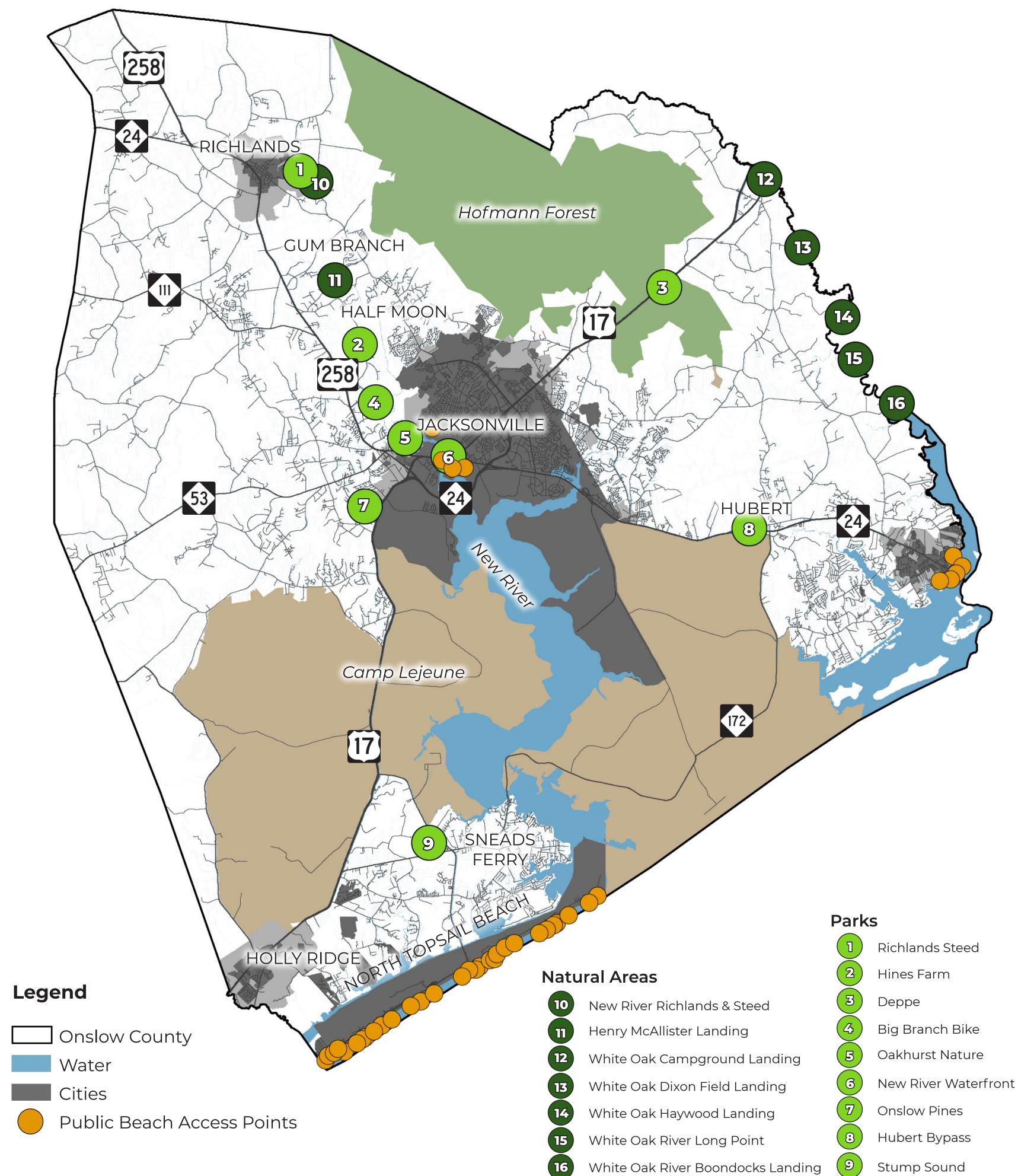
EXISTING LAND COVER



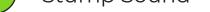
HORIZON 2040

RECREATION

EXISTING PARK AND RECREATION FACILITIES









FUTURE DEVELOPMENT

WHERE AND HOW SHOULD WE GROW?

