




### The Gazette A (secondary) Accident: Real Life



Source: The Gazette - http://www.thegazette.com/subject/news/public-safety/watch-iowa-dot-releases-video-of-deadly-i-35-crash-near-ames-20180206

### An Accident: Underlying Data

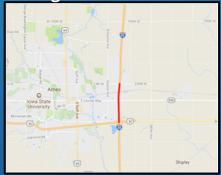




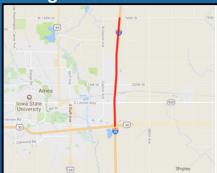
12:30 Crash



#### Congestion at 2:09PM



### Congestion at 4:16 PM

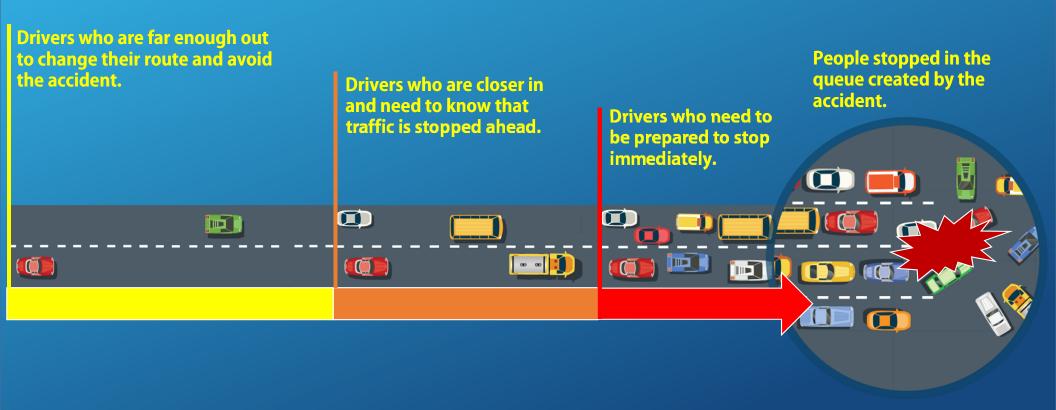


### Congestion at 6:18 PM



### Anatomy of an Accident

(from a Communications Perspective)



## Type A Drivers Informed in advance of the effected area

# Drivers who are far enough out to change their route and avoid the accident. Drivers who are closer in and need to know that traffic is stopped ahead.

STAY

AWAY!!!!

### Information available through:

- Traveler web site
- Email/Text alerts
- IVR Phone system
- HAR/other radio
- Mobile app
  - ✓ Hands-Free, Eyes-Free Audio Alerts
  - ✓ Based on distance from the event
  - ✓ Regular alerts and fast track (low latency) alerts

## Type B Drivers Trapped in the event or resulting queue



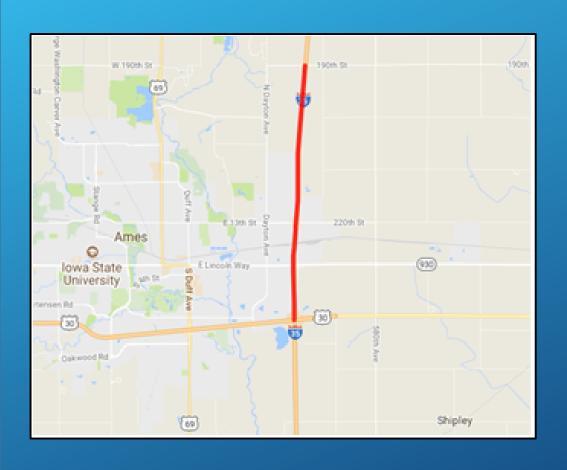
Traditional traveler information methods don't provide these drivers with the information they need.

- Should I stay in my car?
- How long will I be here?
- Does anyone know I am here?
- I am running out of gas, what do I do?
- Should I believe what I am reading on Facebook?

The agency wants more situational awareness to respond more efficiently.

- How long is the backlog queue?
- How many queues are there?
- How many people are in the queue?
- What types of vehicles are in the backlog?
- How do we prevent bad information and bad reputation on social media?

### An Accident: 5 hour closure + delays afterward.



- Pileup involved 50-70 cars
- One fatality, 5-10 people injured who were rushed to hospitals
- ~ 5 miles of stopped traffic
- Stranded motorists bused from scene

## 511Connect On Demand Alerting Service to Travelers

- ☐ Establishes 1-way or 2-way communications during closures or other emergencies.
- □ No App needed no preregistration needed!
- Efficiently pushes official messages to geo-targeted customers

**Dynamic Web Site** 

Txt Msg System

**IVR Phone System** 

On Demand Alerting Service to Travelers

Please Participate.

You are in a car, trapped on a roadway.

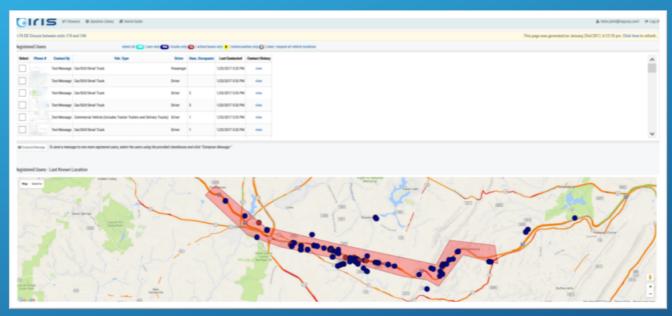
Your cell phone starts to buzz.



You read the alert, and do what it says: VISIT DEMO.511CONNECT.COM



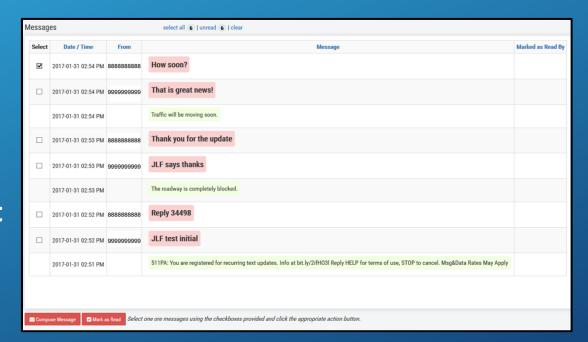
### **Agency Manages Travelers in the Queue**



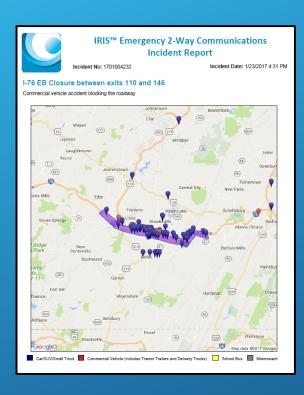
- Web map shows congestion and queues in the area via INRIX data.
- Agency enters event name and description, & draws a shape around the area
- Agency selects questions to send to travelers, & views answers
- Agency views travelers' locations pinned to map


### **Agency Communicates**

- Start two-way communications with participating travelers
  - Individual or "all" two-way text messaging
  - Individual or group robo-calls
- Automatically adapt to different languages
- Option to send IPAWS alert without activating website and 2-way communications.



### **Automatic after-action report**





1/23/2017 5:12:28 PM	Crews have removed the accident vehicle from the roadway, crews are clearing the snow and will release traffic
1/23/2017 5:16:40 PM	Motorists should be prepared to move. Use caution 45 MPH Speed limit in effect.
1/23/2017 5:20:30 PM	Motorist near Allegheny Tunnel, return to your vehicles, be prepared to move.
1/23/2017 5:28:26 PM	Traffic now moving at the Allegheny Tunnel, motorists should clear snow from their vehicle and be prepared to move.
1/23/2017 5:39:51 PM	EB traffic moving at tunnel, stay with your vehicle, be prepared to move
1/23/2017 5:53:07 PM	EB traffic continues to move, WB lanes are being treated by road crews to allow motorists to move.
1/23/2017 6:04:51 PM	Crews are working to plow & treat the westbound roadway, traffic continues to move eastbound
1/23/2017 6:14:08 PM	Westbound traffic is moving at the 125 milepost; eastbound traffic continues to move. Use caution
1/23/2017 6:34:53 PM	Motorists should clear snow from their vehicles and be prepared to move, traffic moving east and westbound
1/23/2017 6:58:29 PM	Traffic continues to move eastbound and westbound at reduced speeds, motorists should use caution.
1/23/2017 7:21:45 PM	Motorists should keep alert and be prepared to move; traffic is moving both eastbound and westbound.
1/23/2017 7:44:43 PM	Crews continue to work to treat the roadway; please be prepared to move and use caution when traveling.
1/23/2017 8:10:04 PM	Traffic is moving, keep alert for crews working to plow or treat the roadway.
1/23/2017 8:37:09 PM	All traffic is reported moving at this time both eastbound and westbound; this incident is closed.
1/23/2017 8:37:35 PM	Operations are back to normal. You are opted out of services for this closure.
Messages Texted Back:	
Message	
Yes	
YES	
Is the tumpike now open?	
Stop	
STOP	
What about I-76 Eastbound by Somerset?	
We are not moving	
Vehicles trying to pass on shoulder.	
Stop.	
I'm eastbound at 118 and haven't moved since 345	
I'm at 117.6 eastbound and nothing is moving either direction	
Eastbound where I'm located is a dead stop	
Traffic is NOT moving	

### Summary – Take Away Points

- No app needed, and uses familiar technologies (text, phone, web).
- Situational awareness.
  - Get a clear picture of event queue length.
  - Get better information about the types of vehicles and people involved in the event.
  - Collect first-hand information from people in the event.
- Accurate updates and the latest relevant information is delivered directly to the traveler from the agency.
- Traveler concerns are monitored and addressed as needed.
- Non-emergency calls reduced (to agency and to 911 centers)

## Thank you!