

Background Report & Emerging Themes

DECEMBER 19TH, 2024 TOWN COUNCIL WORKSHOP

Agenda

- Project Update
- Background Report
 - Public Engagement
 - Background Element Data
- Emerging Themes
- Next Steps

Project Updates

Project website:

Planridgeland.com

Email Updates

42 Subscribers

Town Website

Project Page



Project Updates

- Listening Sessions (October 10 and 11)
- Planning Commission Workshop (October 10)
- Public Kickoff Meeting (October 28)
- Digital Community Survey (October 15 November 15)
- Planning Commission Workshop (November 20)

Listening Sessions, Public Kickoff Meeting, and Community Survey

Listening Sessions

- Over 50 Invited Over 30 Participants
 - Town Staff
 - Utilities and Infrastructure Providers
 - Environmental Organizations
 - School System Representatives
 - Non-Profit Organizations
 - Land Owners
 - Developers and Engineers
 - County Staff
 - Economic Development Representatives

Listening Sessions

Strengths

- Great Services
- Lots of Potential
- Downtown
- Community
- Rural Feel
- Improvements Being Made

Weaknesses

- Staffing and Workforce
- School System
- Vagrants
- Communication / Coordination
- Limited Activities

Listening Sessions

Opportunities

- Trade School
- Learn from Bluffton
- Downtown
- Infill Development
- Outdoor Recreation
- Industrial Growth

Desires

- Nice Grocery Store
- Directed Growth
- Establish Clear Vision
- More to Do
- Improve Communication with Neighbors

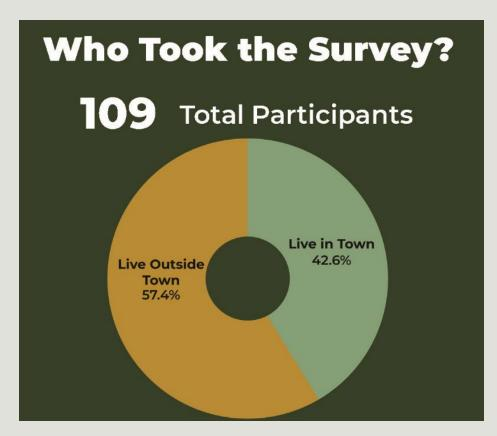
Public Kickoff Meeting

- Monday, October 28th at Blue Heron @
 Lakeside 15 Attendees
 - Advertised on Town and Project Websites, and on Town's Social Media Pages
 - Attendees Could Drop-In Any Time
 Between 2:00 4:00 and 6:00 8:00 pm
 - Boards with Background Information, Scrolling Presentation; Opportunity to Share Big Ideas, Ask Questions, Take Survey, or Leave Comment Cards



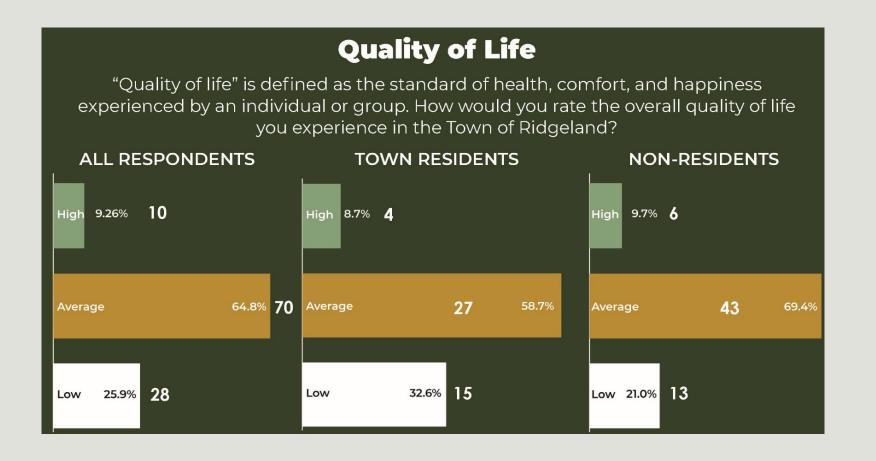


Community Survey - Participants





Community Survey – Quality of Life



Community Survey – Top Values

Top Values What do you value most about Ridgeland?					
ALL RESPONDENTS	TOWN RESIDENTS	NON-RESIDENTS			
#1 Nature & Open Space	#1 Nature & Open Space	#1 Nature & Open Space			
#2 Sense of Community	#2 Proximity to Other Places	#2 Sense of Community			
#3 Proximity to Other Places	#3 Sense of Community	#3 Proximity to Other Places			
#4 Housing Affordability	#4 Housing Affordability	#4 Housing Affordability			
#5 Downtown / Businesses	#5 Historic & Cultural Resources	#5 Downtown / Businesses			

Community Survey - Concerns

Concerns What issues are of concern to you today?				
ALL RESPONDENTS	TOWN RESIDENTS	NON-RESIDENTS		
#1 Roads	#1 Roads	#1 Growth & Development		
#2 Growth & Development	#2 Growth & Development	#2 Roads		
#3 Schools / Education	#3 Schools / Education	#3 Schools / Education		
#4 Traffic	#4 Traffic	#4 Traffic		
#5 Appearance	#5 Appearance	#5 Housing		

Community Survey - Vision

Vision

Thinking about the next five to ten years, please describe your vision for the future of the Town. What should change? What should stay the same?

Focus on Tourism

Improved Downtown

More Things to Do More Retail

More Development Good Supermarket Jobs, Employment, Business

Greater Government Transparency

Improve Infrastructure
Smart Growth More Walkable

Improve Appearance
Public Safety Growth

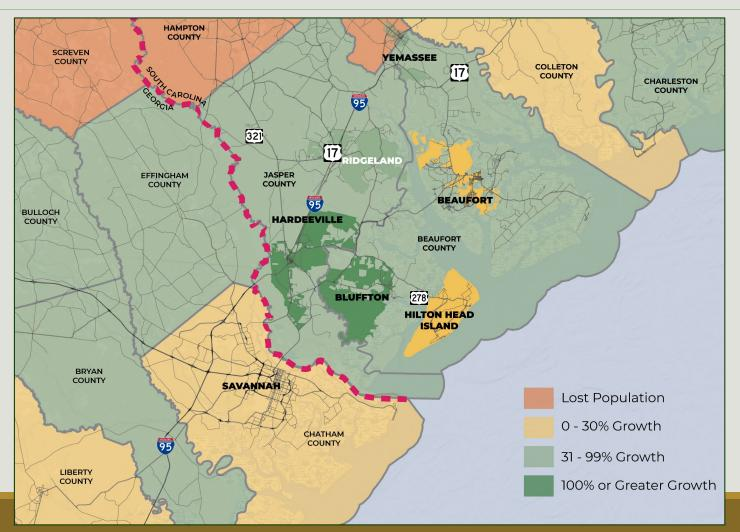
Background Highlights

Background Elements

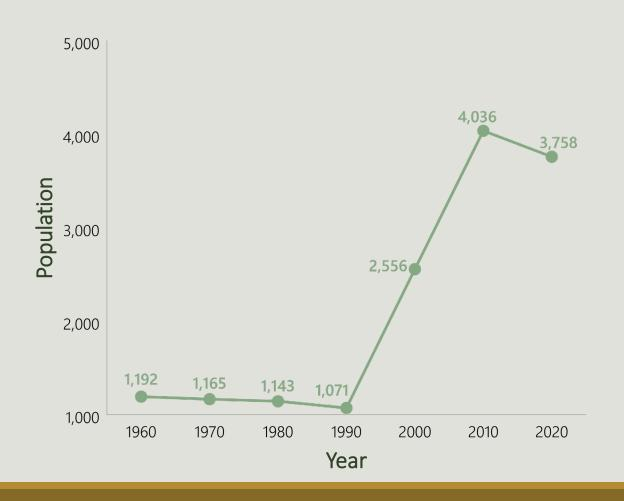
- Population
- Economic Development
- Natural Resources
- Cultural Resources
- Community Facilities

- Housing
- Land Use
- Transportation
- Resiliency
- Priority Investment

Regional Population Change (2000 – 2020)



Ridgeland's Historic Population

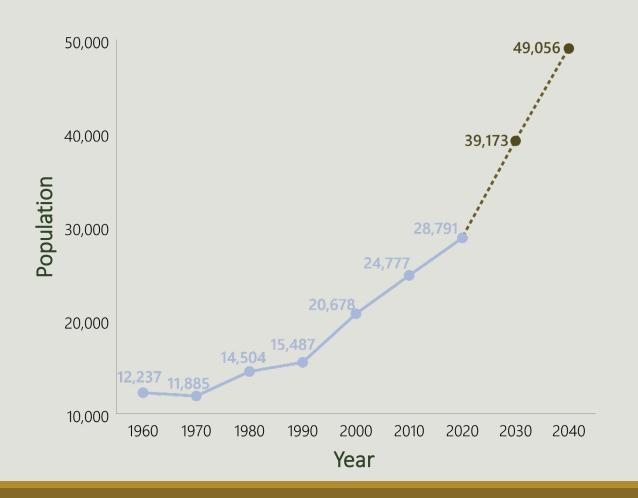


3,737

Estimated population 2022

Source: US Census Bureau, Decennial Census

Jasper County's Population



29,444

Estimated population 2022

The State projects the County to grow by almost 20,000 residents by 2040

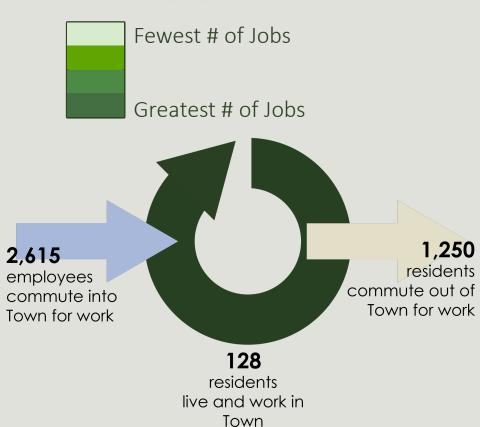
Source: Decennial Census and SC Revenue & Fiscal Affairs Office

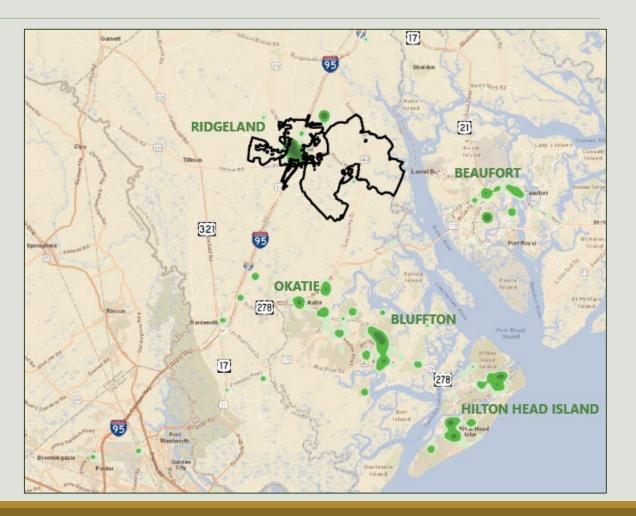
Regional Populations

Geography	2000 Population	2010 Population	2020 Population
Ridgeland	2,556	4,036	3,758
Jasper County	20,678	24,777	28,791
Hardeeville	1,845	2,952	7,473
Beaufort County	120,937	162,233	187,117
South Carolina	4,012,012	4,625,364	5,118,425

Economy

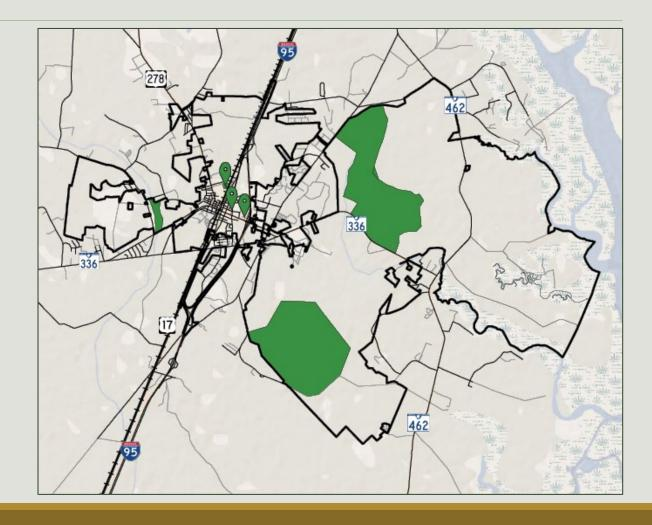
Resident Employment Locations





Protected and Conservation Lands

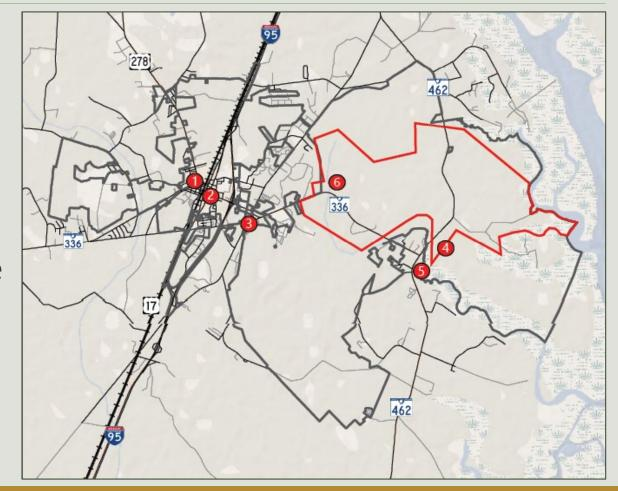
- Almost 15% of total land area is protected from development
- Almost 4,400 acres



Source: The Nature Conservancy

National Register Sites

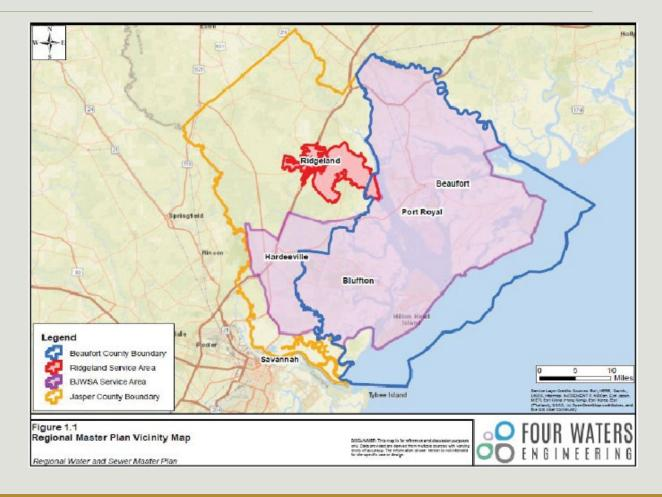
- 1. Jasper County Courthouse
- 2. Sinclair Service Station
- 3. The Church of the Holy Trinity
- 4. Old House Plantation
- 5. White Hall Plantation House Ruins and Oak Avenue
- 6. Honey Hill / Boyd's Neck Battlefield



Source: National Park Service, Department of the Interior

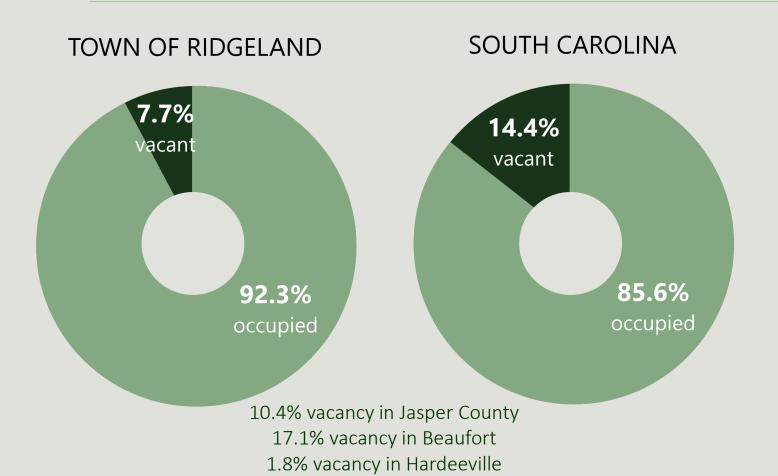
Community Facilities

- Water and Sewer Service
- Stormwater Management
- Solid Waste Collection
- Police and Fire Protection
- Government Facilities
- Schools and Library
- Parks and Recreation



Source: The Nature Conservancy

Housing Occupancy and Type









Source: US Census Bureau, American Community Survey (2022)

Land Cover (2023)

Water Bodies

Streams

Wetlands

Forests

Shrubland

Cropland

Developed Land

Roads

38.4% of Town is Wetlands or Water

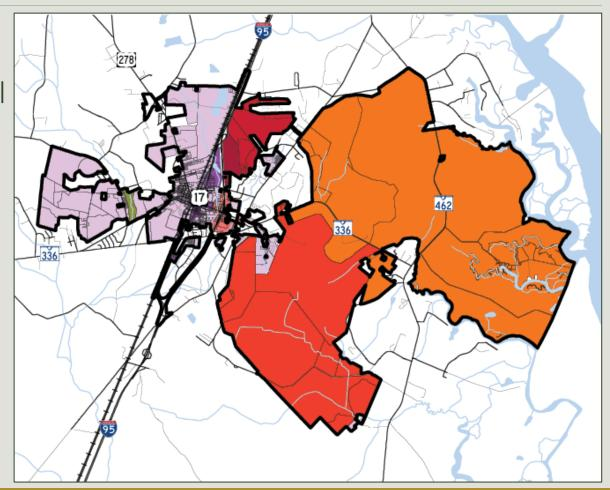
Source: United States Department of Agriculture National Agricultural Statistics Service

10.2% of Town

Limits Developed

Regulating Plan / Transect Map

- T1 Natural Zone
- T3 Neighborhood General
- T4 Neighborhood Core
- T5 Town Center / Main St
- SD Exit 21
- SD Genesis
- SD Good Hope
- SD Moultrie
- SD Industrial



Proposed & Approved Development

Development	# of Residential Units / Commercial Area	Status
Weathersbee	96 Units	Under Construction
Fox Chase	180 Units	Under Construction
Grahamville Farms	75 Units	Under Construction
The Grove at Bee's Creek	90 Units	Under Construction
Ridgeland Village	13 Units	Approved
The Highlands	238 Units	Approved
Bee's Creek Plantation	90 Units	Approved
Nimmer Tract	1,300 Units	Approved
Moultrie Tract	2,600 Units, 6M sf of Commercial	Approved
	4,682 total units approved	

Population Projections

Projection Year	Based on Town Growth Rate ¹	Based on County Growth Rate ²	Based on Approved Development ³
2023	3,716	3,824	3,758
2027	3,695	3,914	5,939
2032	3,674	4,005	9,566
2037	3,654	4,099	_
2042	3,633	4,195	66,376

^{1.} Town Growth Rate (2020 – 2022) is -0.6%

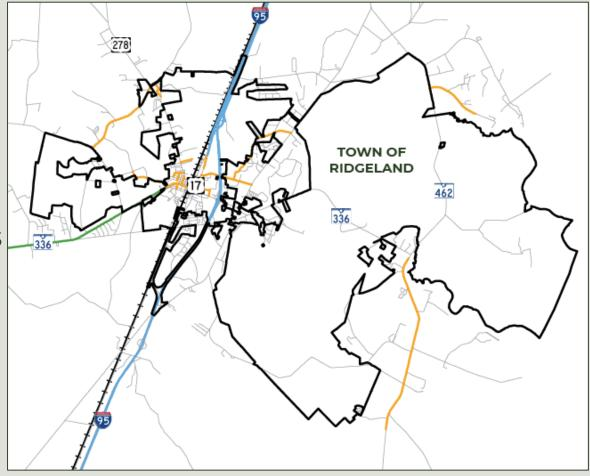
^{2.} County Growth Rate (2020 – 2022) is 2.3%

^{3.} Assumes all approved development from Table 12 (excluding Nimmer and Moultrie Tracts) are developed by 2027 (with average HH size), that Nimmer Tract is developed by 2032 (with average HH size), and that Moultrie Tract and all SDs are built out at average HH size by 2042

SCDOT Programmed Projects

Project Types

- ---- Rehabilitation & Resurfacing
- Center Line/Rumble Strips
- Widen/Corridor Improvements
- —— Local Roads

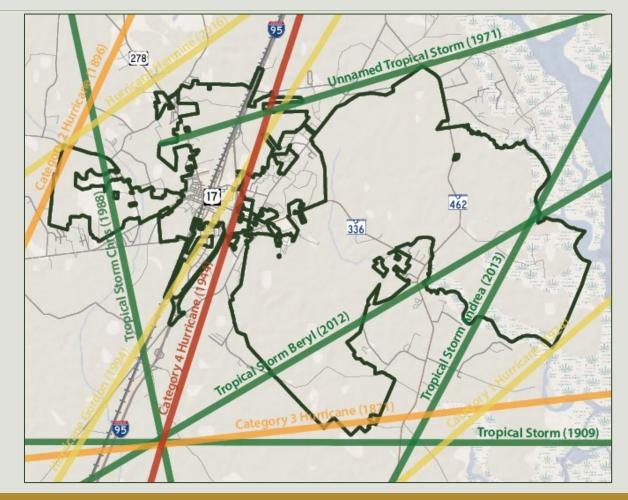


Source: South Carolina Department of Transportation (2024)

Historic Tropical Storm & Hurricane Paths

Storm Category

- Tropical Storm
- Category 1 Hurricane
- Category 2 Hurricane
- Category 4 Hurricane



Source: South Carolina Department of Transportation (2024)

Emerging Themes

Emerging Themes



Growth Management

- Future Land Use Map
- Annexation Priorities / Urban Growth Boundary
- Infill Development
- Utilities / Infrastructure
- Planned Developments / Special Districts

Downtown

- Physical Improvements
- Beautification
- Redevelopment
- Downtown Management Organization
- Events / Activation

Historic, Cultural, and Natural Resources

- Eco-Tourism / Historical Asset-Based Tourism
- Historic Preservation
- Protection of Wetlands and Sensitive Areas
- Expanded Public Water Access
- Regional Trails and Blueways
- Improved Hospitality (hotels and restaurants)

Economic Development

- Workforce Training and Improvements
- Industry Attraction
- Commercial Development (assess land area and zoning issues)
- Community College or Similar Tools

Coordination

- Work with County on Growth Management Initiatives
- Participate in SoLoCo and Similar Regional Partnerships
- Leverage Regional Successes to Improve Ridgeland

Appearance

- Strengthen Code Enforcement
- New Entrance and Wayfinding Signage
- Beautification Efforts Downtown
- Street and Public Space Maintenance
- Reduce Loitering / Clean Up Parks

Next Steps

- Prepare Draft Plan
- Planning Commission Workshop (early 2025)
- Public Meeting (Spring 2025)