















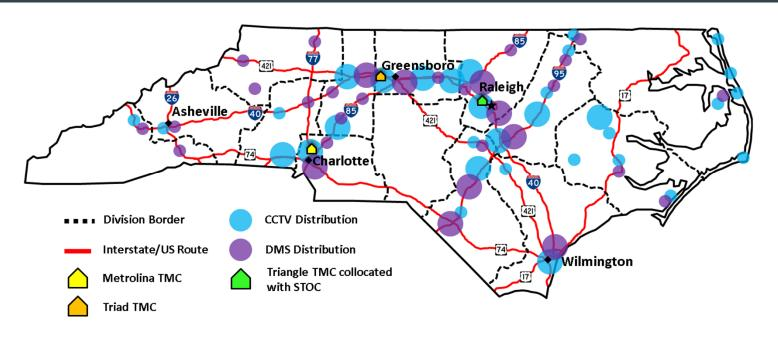




Today – Overview of ITS in North Carolina

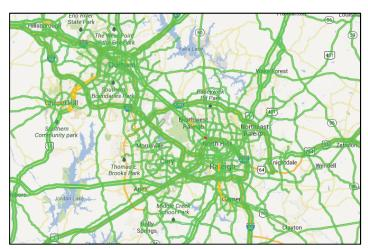
Meredith McDiarmid, PE, CPM February 11, 2017

ncdot.gov



Intelligent Transportation System (ITS) Coverage

Region	CCTV	DMS	
Asheville	35	21	
Metrolina	117	37	
Triad	331	60	
Triangle	266	57	
Wilmington	42	15	
STOC	337	101	
TOTAL	1,128	291	

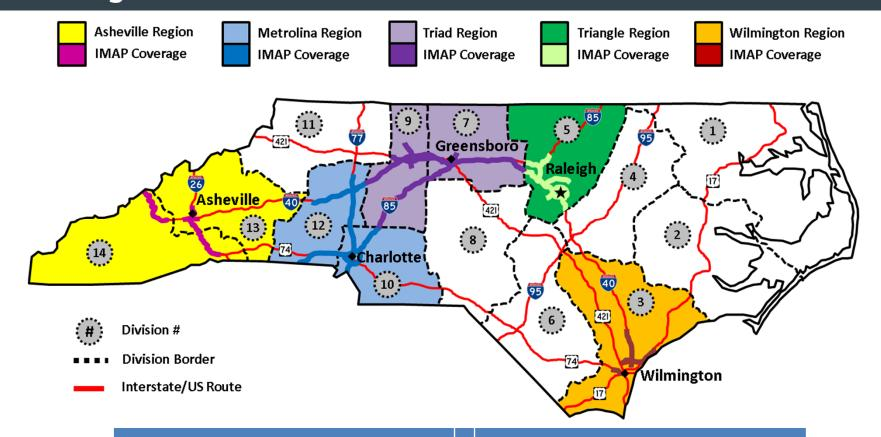


Speed Detection Coverage:

17,000 miles of NC Interstates,

Primary Routes, and Arterial Routes

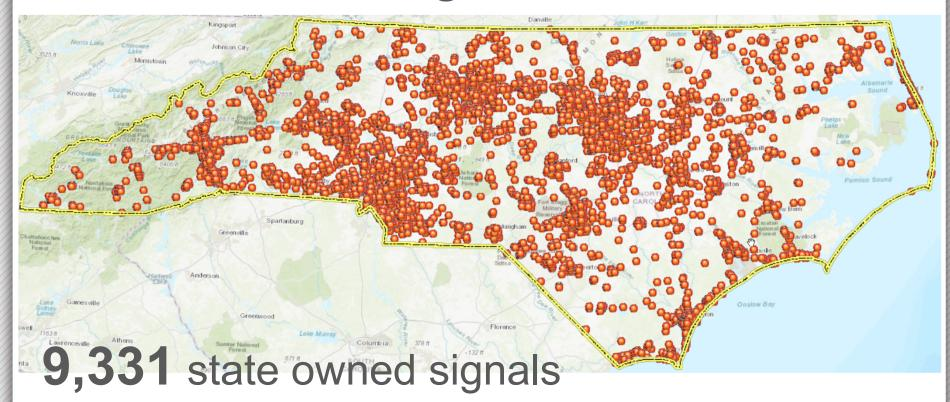
ncdot.gov



Regional Roadway Characteristics			IMAP Coverage & Annual Stops				
Region	CL Miles	Interstate CL		Region	CL Miles	Annual	
	Maintained	Miles			Patrolled	IMAP Stops	
Asheville	10,050	181		Asheville*	173	9,193	
Metrolina	11,025	243		Metrolina	201	23,830	
Triad	10,553	237		Triad*	269	15,184	
Triangle	6,580	149		Triangle*	148	13,685	
Wilmington	5,603	100		Wilmington*	52	1,033	
Rural Divisions	35,727	385		TOTAL	843	62,925	
TOTAL	79,538	1,295		*IMAP Regions dispatched by STOC operators			

3

Signals



3,632 operated by municipalities

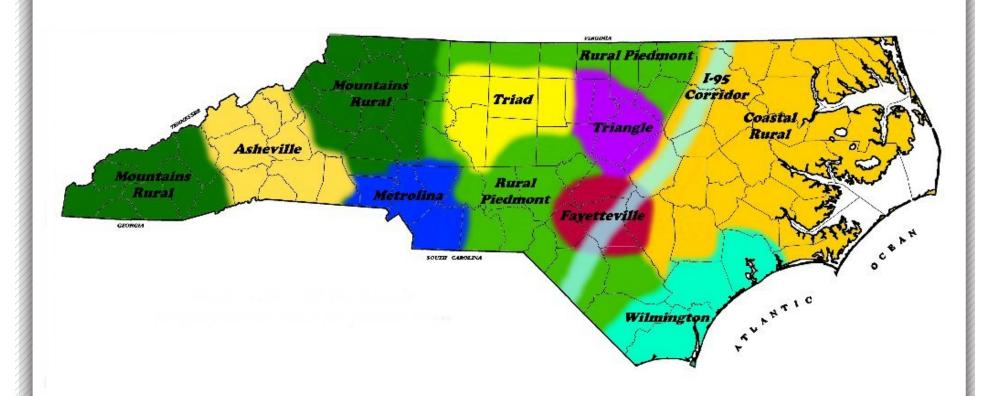
5,499 operated by NCDOT

Signals in Systems

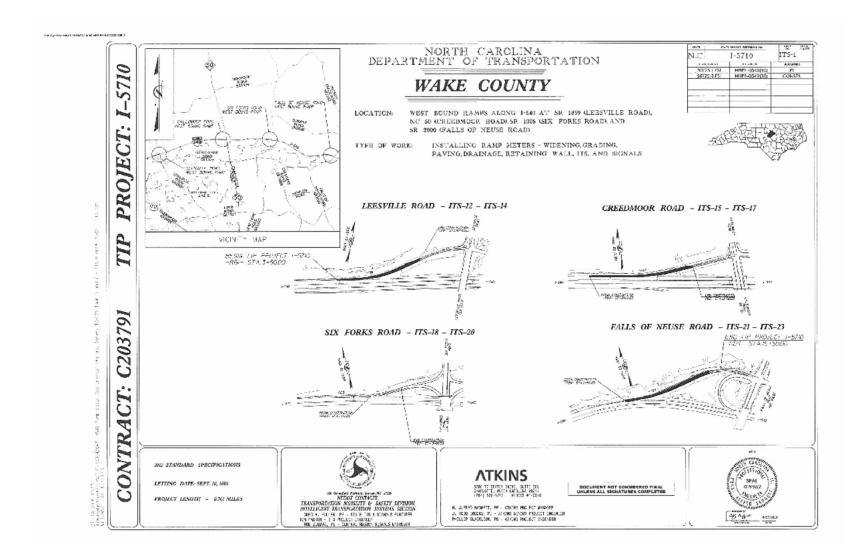


ncdot.gov

Planning



Design



Operations

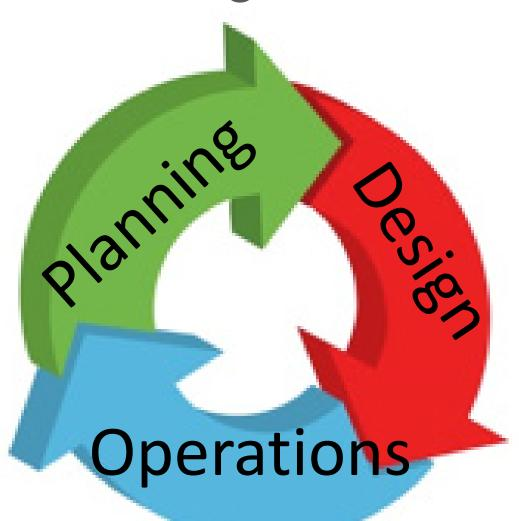


Collaboration





Integration























Today – Overview of ITS in North Carolina

Meredith McDiarmid, PE, CPM mmcdiarmid@ncdot.gov 919-814-5030