

# Geospatial Intelligence for Environmental Compliance Assurance Project (GIECA)

Laura Calcagni (ISPRA) & Federico Filipponi (ISPRA)

Cross-Cutting Tools & Approaches Expert Team IMPEL Open Day - 05 February 2025



### THE CONTEXT



From the 4Network Conference (Rome, 23<sup>rd</sup> 2023): ... need to actively seek opportunities to improve the use of new techniques such as big data analysis, geointelligence (satellites, drones) and artificial intelligence, that will enable authorities to detect and act earlier on potential breaches and respond quickly to any issues, with clearer priority areas and targets



## THE GOAL



**IDENTIFING** effective methodological approaches

**IMPROVING** technical capability of inspectors

INCREASING ENVIRONMENTAL AGENCIES
AND REGULATORS CAPABILITY TO USE
GEOSPATIAL INTELLIGENCE

**RAISING** awareness of prosecutors and judges

**PERFORMING** analysis of the courts requirements

### FIRST PHASE – IMPEL GIEDA PROJECT





Database identification and query

Analysis of EU reports

Questionnairebased survey

### IMPEL GIEDA PROJECT: OUTCOMES



Database identification and query

**Absence** of official databases focused on environmental damage cases at European and national level

Analysis of EU reports

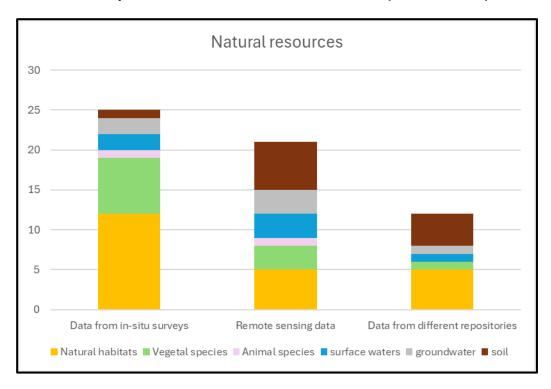
Reports focused on procedural and legal issues without specific information about technical aspects (e.g. data used, methodology)

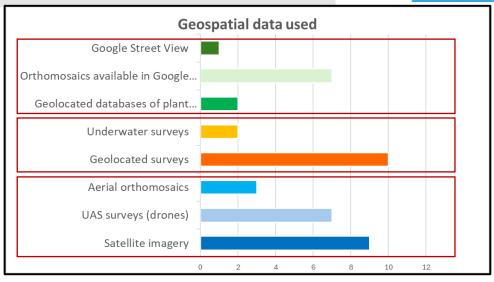
### IMPEL GIEDA PROJECT: OUTCOMES

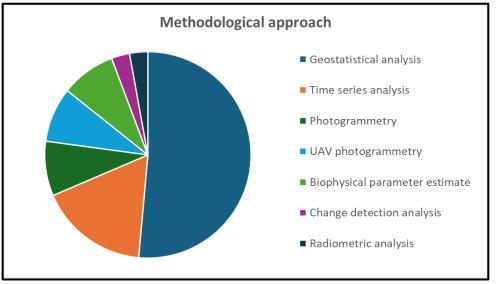


# Questionnairebased survey

### **42** responses from **7** countries (**28** cases)





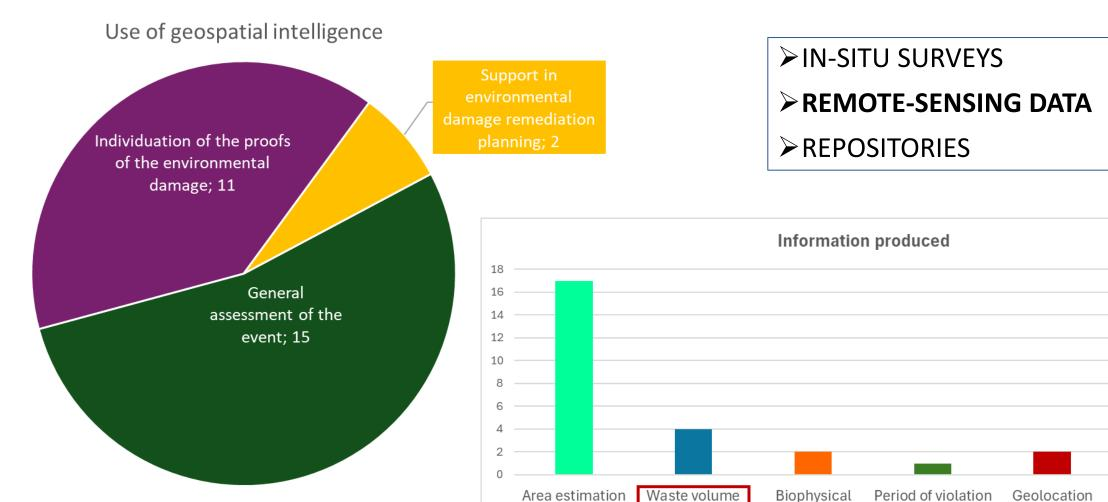


# GEOSPATIAL INTELLIGENCE AND ENVIRONMENTAL DAMAGE

**Qualitative/quantitative information** 



Other



estimation

parameters

### IMPEL GIECA PROJECT



#### **EXTENDING INVESTIGATION TO ENVIRONMENTAL CRIMES**

Optimize the capacity o	of environmental agencies and inspectorate.	s to use geospatial intelligence

☐ Satellite data features: revisit time, spatial resolution, cloud coverage

☐ Integration of different data: satellite, UAV, in-situ surveys

☐ Uncertainty estimation

TECHNICAL ISSUES

### **LEGAL AND PROCEDURAL ISSUES**

Define the admissibility criteria of geospatial-based evidence in court

☐ Use of open-access data and software

☐Role of pubblic officials in-situ surveys

### IMPEL GIECA PROJECT FUNDAMENTALS





Interacting with EUFJE, ENPE and EnviCrimeNet networks in order to analyse requirements and provide a baseline of needs that could be used to setup action aimed at improving agencies capacity

Reporting on demonstration real cases to set up technical and juridical requirements

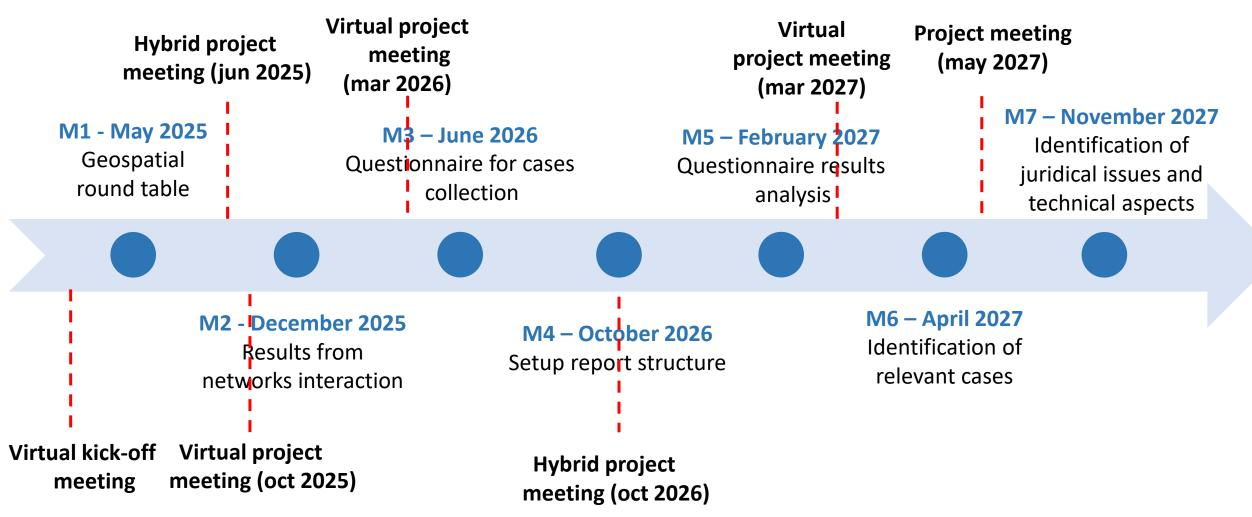




6 Core Team Members + 28 Project Team Members (from 16 Countries) 20 Supporting Contributors

### IMPEL GIECA PROJECT MILESTONES AND MEETINGS









### **Contact information:**

- For joining this project: If you work for an IMPEL member organisation and would like to join the project or receive further information, please contact the National Coordinator of your country and the Project Manager at <a href="mailto:laura.calcagni@isprambiente.it">laura.calcagni@isprambiente.it</a>, <a href="mailto:federico.filipponi@isprambiente.it">federico.filipponi@isprambiente.it</a>
- For becoming a member of IMPEL: If you are from an Environmental Authority or association of authorities that is based in a member state of the EU, a candidate country or another country applying Community law and would be interested in becoming a member of IMPEL, please contact IMPEL Secretariat at <a href="mailto:info@impel.eu">info@impel.eu</a> for more information.
- ✓ For all other interested parties: please check out our new website for further information! www.impel.eu

