Help Me Help You:

Using Crowdsourced Data, Microservices, and Agile Methodology for Improving Operations and Customer Service

> Brendan Kaplan Advantage Engineering



































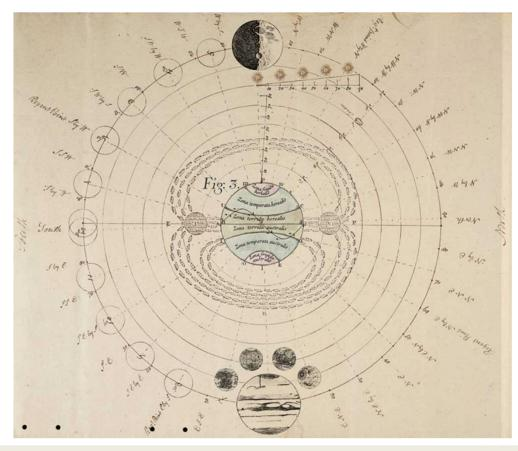






Crowdsourcing

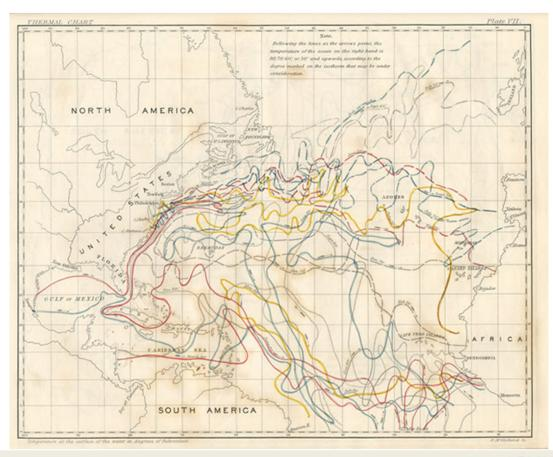




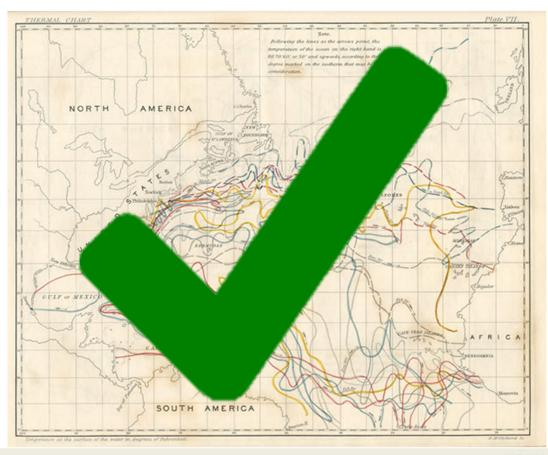








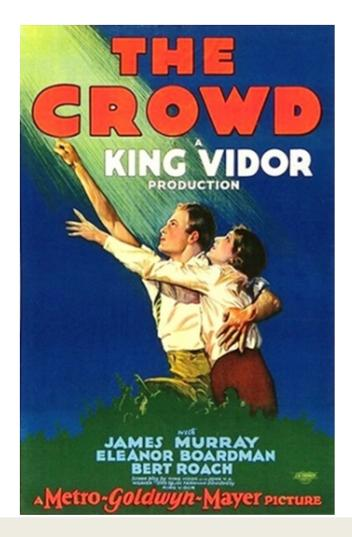
















U

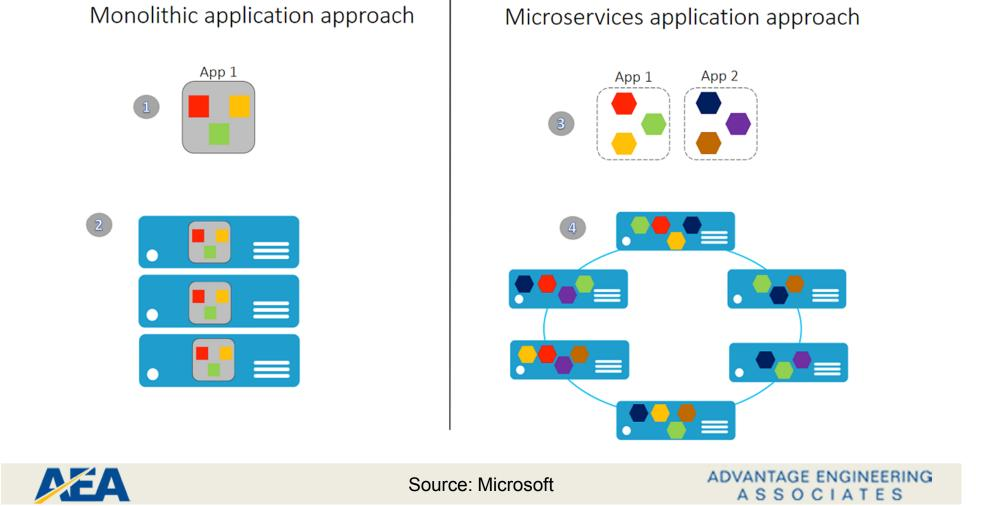
Microservices



- Encapsulate a customer or business scenario.
- Developed by a small engineering team.
- Written in any programming language and use any framework.
- Consist of code and (optionally) state, both of which are independently versioned, deployed, and scaled.
- Interact with other microservices over well-defined interfaces and protocols.
- Have unique names (URLs) used to resolve their location.
- Remain consistent and available in the presence of failures

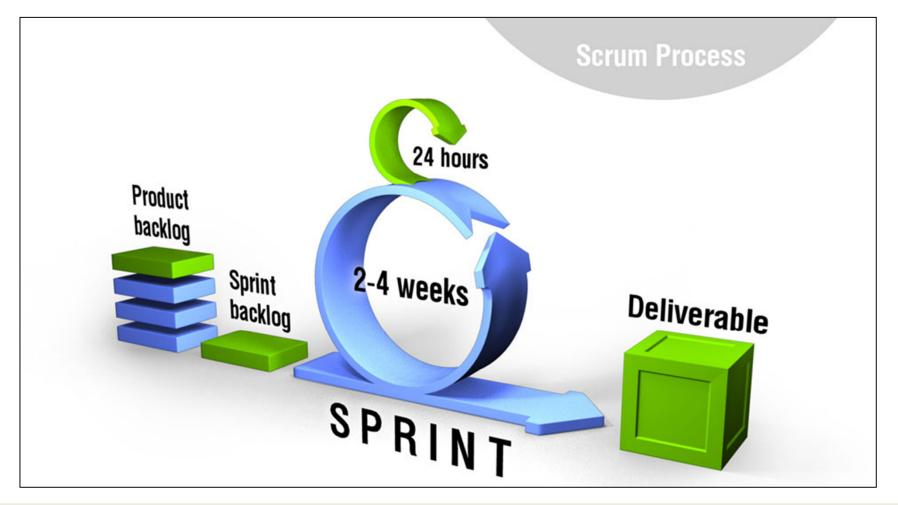


Source: Microsoft



Agile Methodology

















Waze: Maintain Situational Awareness





Waze: Aid Customer Navigation





Communicate w/ Customers to Set Expectations and Improve Experience










CCP Members – Waze HQ – Map Community





XIRA Dashboards - Projects - Issues - Boards -० 📢 🕐 🗱 न 🌉 न Create Search Home Base Ted's Board Add gadget Edit layout ... Andy's Board **Brendan's Board** 'My Mentions is Past 7 Days' below shows '@Mentions' Your work graph will appear on top, with text tickets below. 'Activity Stream' shows recent acctivity within the system, Waze Maps that are directed towards you in past 7 days. just like Facebook newsfeed shows all all activity from all your friends on FB. Graph on top, text tickets below. Click Technical Work **Created vs. Resolved Chart: My Issues** 'Show More' at bottom of 'Activity Stream' for more items. Filter Results: My Mentions in Past 7 Days Waze Community Board Ρ Updated ↓ T Key Summary Created vs. Resolved Chart: All Issues Home Base 60 OPS-8 OPS-4 / Give ↑ 07/Jul/17 2nd Account to Status Board AOC and LGA 40 Rizwan's Board 40 MOC + Enter Farukh's Board Trips into 30 **TrafficView** Partner Responsibility 20 Board ✓ FEED-1 GTFS Feed for ↑ 07/Jul/17 20 Kathleen's Board **JFK** 07/Jul/17 COM-7 Assist in adding 1 28 May 2017 08 Jul 2017 10 Waze Live map to LGA Website Issues in the last 45 days (grouped daily) View in 0 25 Jun 2017 08 Jul 2017 Issue navigator COM-5 Use Waze as a 👌 🕇 07/Jul/17 crash mitigation O Created issues (70) Issues in the last 14 days (grouped daily) View in strategy O Resolved issues (40) Issue navigator 06/Jul/17 CLS-2 Jones Road 1 O Created issues (44) MTE Resolved issues (39) Filter Results: My Work WFD-10 WFD-6 / ↑ 03/Jul/17 Multiple Ρ T Key Summary Usernames ✓ XCOM-3 Confirm movement of Waze 1 Activity Stream **CCP** Umbrella DFE integration from dev to Feature Activity Stream 📰 🗐 🐩 🔝 production AEA ADVANTAGE ENGINEERING ASSOCIATES

XJIRA Dashboards - Projects - Issues - Boards -० 📢 🕐 🗱 न 🌉 न Create Search Status Board Ted's Board Add gadget Edit layout ••• Andy's Board Filter Results: Status: To Do Filter Results: Status: In Progress Filter Results: Status: Waiting for Waze **Brendan's Board** Key 个 P T Summary T Key Summary Ρ T Key Summary Ρ Waze Maps ✓ VOICE-2 Port Newark/Elizabeth Voice ↑ Analyze TrafficView Logger WDI-25 Travel Time Formatting Bug ANY-3 🕇 **~ Technical Work** data output for data quality Match Waze Community WDI-33 WDI-5 / Ask Waze ↑ review 1–1 of 1 Board difference between API urls Follow up With Scott M re: APPL-6 1 ~ Home Base VFD-3 Frontage Feature Υ Document Pie Chart: All Status Board Brendan coordinate w/ Mike ATMS-1 ↑ 🔽 VFD-1 Waze - Flight Integration ↑ **Rizwan's Board** W. to scheduling time for ATMS interface building VOICE-6 George Washington Bridge 1 Farukh's Board Voice Match ATMS-2 Brendan Initial Scheduling w/ Partner Responsibility Board **Desk Staff** 1–5 of 7 1 2 🕨 Kathleen's Board ATMS-6 1 Maps API Protocals Filter Results: Status: On Hold 1-5 of 79 1 2 3 4 5 6 7 8 9 🕨 T Key Summary Ρ ↑ ANY-1 Zendrive @ LGA Filter Results: Status: Done Ρ 1–1 of 1 Key Summary Т ✓ VOICE-4 JFK Airport Voice Match ↑ 🔁 WDI-24 WDI-16 / Address ↑ TravelTime Bug **Traffic View Bug** ↑ WFD-8 Status Total Issues: 150 COM-7 Assist in adding Waze Live Υ map to LGA Website To Do 79

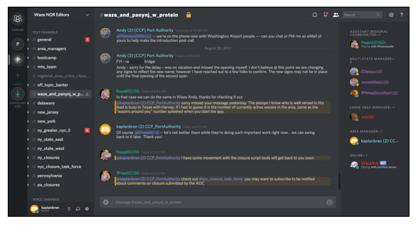


Innes Deed MTC

ୟୁ	Waze NOR Editors	~ #wa	aze_and_panynj_w_protein		¢	Ļ 🕆			@?
O ONLINE	TEXT CHANNELS # general # area_managers 	1	Andy (2) [CCP] Port Authority Yeste we're on the ph yours to help make the introduction po	hone now with Washington Airport people -	can you chat or PM me an eMail o			NT REGIONAL NATOR—1 ying with Wazeop	
+ - - - - - - - - - - - - -	 # bootcamp # mte_team # regional_area_crisis_close 			ncation and missed the opening myself. I don wever I have reached out to a few folks to co			MULTI ST	TATE MANAG	iER—
	 # off_topic_banter # waze_and_panynj_w_p # delaware # new_jersey 			sorry missed your message yesterday. The p had to guess it is the number of currently ac		ıe	Large A	REA MANAGE	R—1
	 # new_york # ny_greater_nyc_li # ny_state_east 		kaplanbren (2) CCP_PortAuthority Of course let's not bo back to it later. Thank you!	Today at 9:12 AM other them while they're doing such importa	ant work right now we can swing			ANAGER—1 aplanbren (2) CC
	 # ny_state_west # ny_closures # nyc_closure_task_force # pennsylvania 	© 6	Parallel Today at 3:12 PM	I have some movement with the closure scri			ONLINE-	-1 azeBot ying with junction	n boxes
	 # pa_closures voice channels kaplanbren & R + 	Message #waze_and_panynj_w_protein		y want to subscribe to be notified	æ				
							E ENGI C I A		NG



JIRA + Confluence = \$20/ mo 40 hours to install and configure



Discord = Free

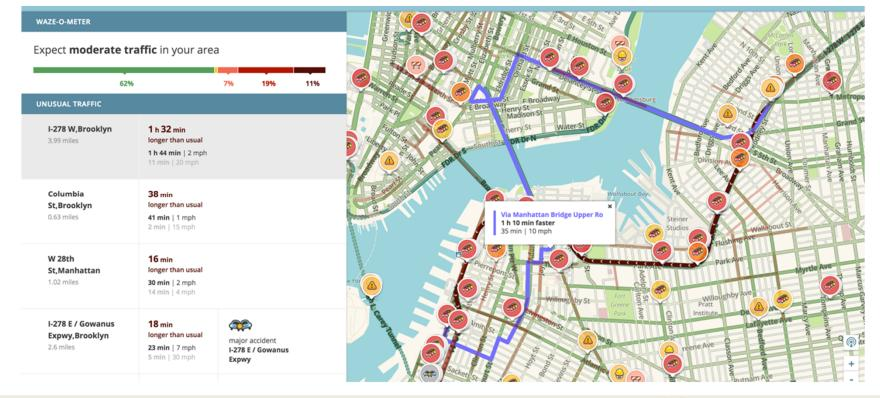


Waze: Maintain Situational Awareness





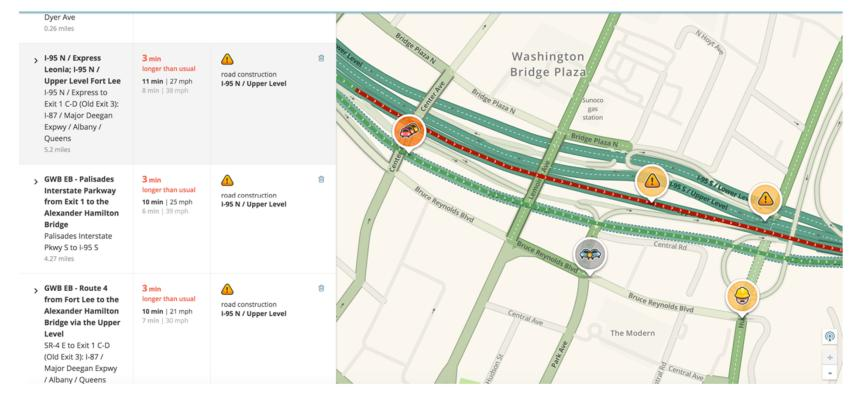
Specifics – Maintain Situational Awareness







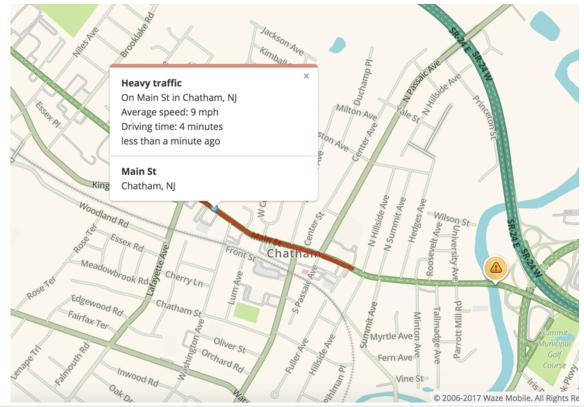
Specifics – Maintain Situational Awareness







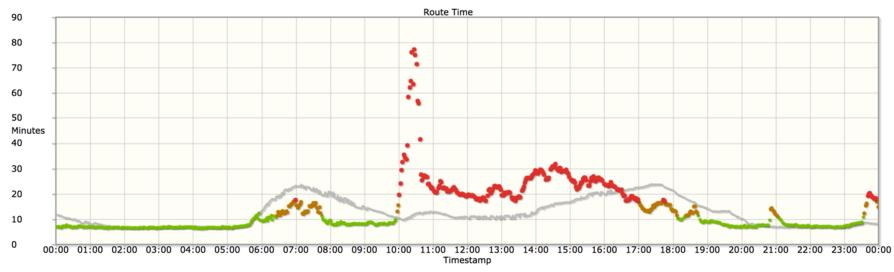
Specifics – Maintain Situational Awareness







GWB - PIP Helix Const - EB - NJ Side to NY Side (From I-80/I-95 Local to Amterdam Ave via X-Over)



« Route list - Period: 2017-06-30 | 2017-07-01 | 2017-07-02 | 2017-07-03 | 2017-07-04 | 2017-07-05 | 2017-07-06 | 2017-07-07 | 2017-07-08 | 24 hours





Specifics – Maintain Situational Awareness

Timestamp	Route Time	Usual Time	Delay	Jam Level
2017-07-07				
23:59:48	14:46	08:10	7 mins (80%)	
23:57:04	16:48	08:12	9 mins (104%)	##
23:55:41	18:11	08:12	10 mins (121%)	
23:52:58	17:56	08:14	10 mins (117%)	
23:51:36	18:18	08:15	10 mins (121%)	
23:48:52	18:45	08:21	10 mins (124%)	
23:47:32	19:12	08:23	11 mins (129%)	
23:44:40	20:14	08:26	12 mins (139%)	
23:43:19	19:56	08:30	11 mins (134%)	
23:41:56	19:10	08:32	11 mins (124%)	



Specifics – Maintain Situational Awareness



GWB - PIP Helix Const - EB - NJ Side to NY Side (From I-80/I-95 Local to Amterdam Ave via X-Over) * Bodellist - Period: 2022-05-20 | 2022-07-20 | 2022-07-20 | 2022-07-20 | 2022-07-20 | 2022-07-20 | 2022-07-20 | 2022-07-20 | 2022-07-20 | 2022-07-20 | 2022-07-20 | 2022-07-20 | 2022-07-20 | 2022-07-20 | 2022-07-20 | 2022-07-20 | 2022-07-20 | 2022-07-20 | 2022-07-20 | 2022-07-20 | 2022-07-20 | 2022-07-20 | 2022-07-20 | 2022-07-20 | 2022-07-20 | 2022-07-20 | 2022-07-20 | 2022-07-20 | 2022-07-20 | 2022-07-20 | 2022-07-20 | 2022-07-20 | 2022-07-20 | 2022-07-20 | 2022-07-20 | 2022-07-20 | 2022-07-20 | 2022-07-20 | 2022-07-20 | 2022-07-20 | 2022-07-20 | 2022-07-20 | 2022-07-20 | 2022-07-20 | 2022-07-20 | 2022-07-20 | 2022-07-20 | 2022-07-20 | 2022-07-20 | 2022-07-20 | 2022-07-20 | 2022-07-20 | 2022-07-20 | 2022-07-20 | 2022-07-20 | 2022-07-20 | 2022-07-20 | 2022-07-20 | 2022-07-20 | 2022-07-20 | 2022-07-20 | 2022-07-20 | 2022-07-20 | 2022-07-20 | 2022-07-20 | 2022-07-20 | 2022-07-20 | 2022-07-20 | 2022-07-20 | 2022-07-20 | 2022-07-20 | 2022-07-20 | 2022-07-20 | 2022-07-20 | 2022-07-20 | 2022-07-20 | 2022-07-20 | 2022-07-20 | 2022-07-20 | 2022-07-20 | 2022-07-20 | 2022-07-20 | 2022-07-20 | 2022-07-20 | 2022-07-20 | 2022-07-20 | 2022-07-20 | 2022-07-20 | 2022-07-20 | 2022-07-20 | 2022-07-20 | 2022-07-20 | 2022-07-20 | 2022-07-20 | 2022-07-20 | 2022-07-20 | 2022-07-20 | 2022-07-20 | 2022-07-20 | 2022-07-20 | 2022-07-20 | 2022-07-20 | 2022-07-20 | 2022-07-20 | 2022-07-20 | 2022-07-20 | 2022-07-20 | 2022-07-20 | 2022-07-20 | 2022-07-20 | 2022-07-20 | 2022-07-20 | 2022-07-20 | 2022-07-20 | 2022-07-20 | 2022-07-20 | 2022-07-20 | 2022-07-20 | 2022-07-20 | 2022-07-20 | 2022-07-20 | 2022-07-20 | 2022-07-20 | 2022-07-20 | 2022-07-20 | 2022-07-20 | 2022-07-20 | 2022-07-20 | 2022-07-20 | 2022-07-20 | 2022-07-20 | 2022-07-20 | 2022-07-20 | 2022-07-20 | 2022-07-20 | 2022-07-20 | 2022-07-20 | 2022-07-20 | 2022-07-20 | 2022-07-20 | 2022-07-20 | 2022-07-20 | 2022-07-20 | 2022-07-20 | 2022-07-20 | 2022-07-20 | 2022-07-20 | 2022-07-20 | 2

10 hours spread over 7 days Non-technical 10 hours spread over 2 days JSON/ XML, JavaScript



Waze: Aid Customer Navigation





Specifics - Navigation













Before

Present





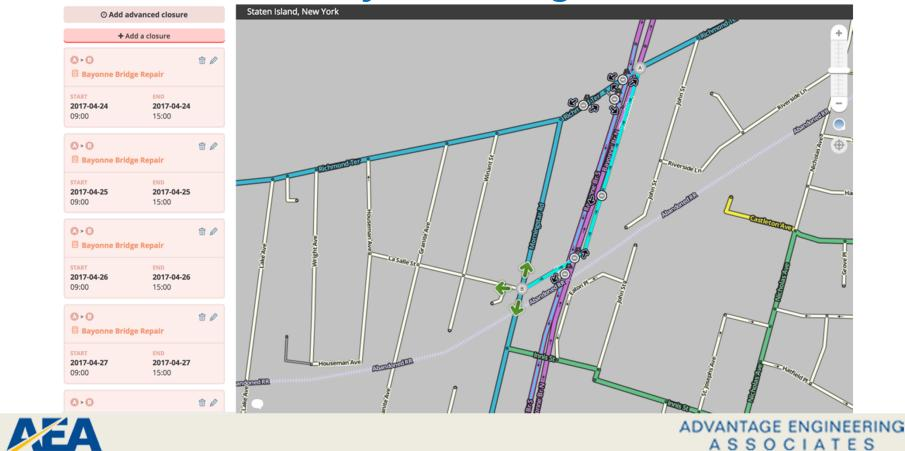

























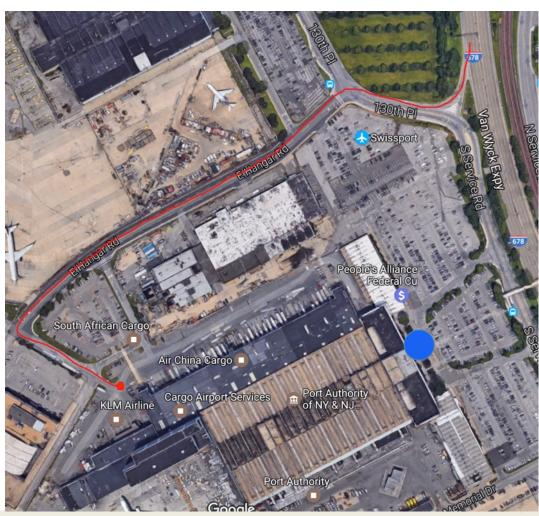
Specifics – Map Maintenance





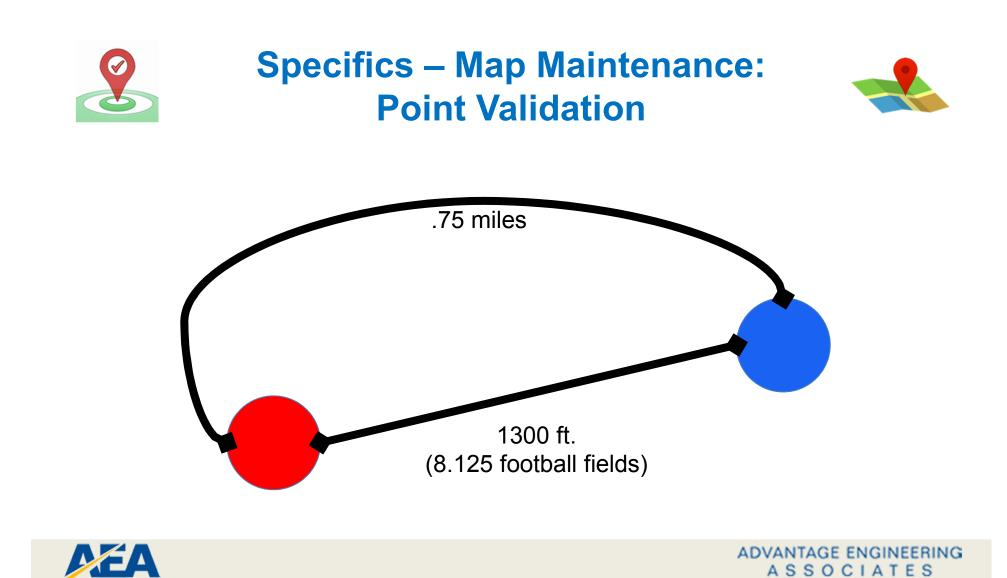








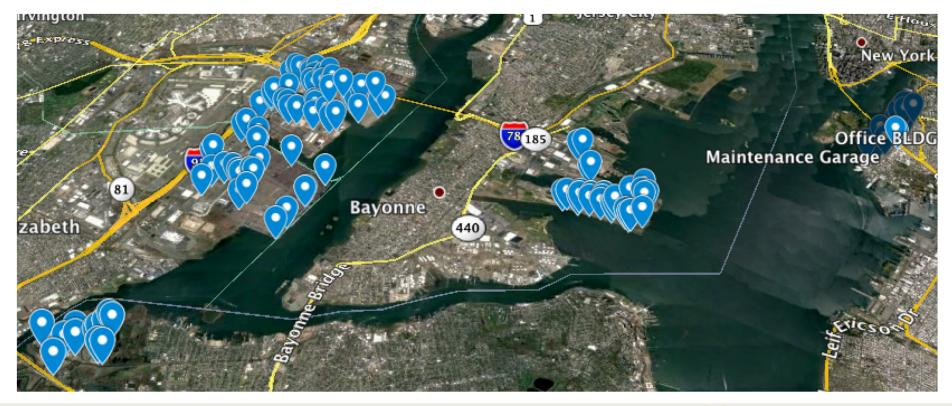






Specifics – Map Maintenance: Point Validation



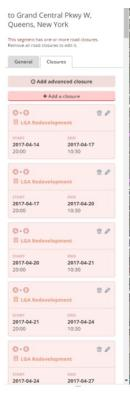






Specifics – Map Maintenance: Real World/ Digital Map Match











Specifics – Map Maintenance: Real World/ Digital Map Match











Specifics – Navigation







Closures	~	Steel Erection Closures		
Pages		Brendar Sep 26, 2		
Airport Closures Closure Permaliriks to Create		Road Asset Name	Waze Permalitik	
Goethals Bridge Closures		Buttenhook B	https://www.waze.com/editor/Tenv-usa&ion73.86918&iet+40.77194&s=3263764&zcom-6&segments=5784061	
Hudson River Crossing Closures		Exit 6	https://www.waze.com/editor?env=usa&ion=-73.80998&ist=40.77164&s=3525009&zoom=6&segments=50877815	
Misc. Closures Steel Erection Closures		WB Service Road	https://www.wsze.com/editor/? env-usa5ion=-73.855668ist=40.765648s=32637648.zoom=68.segments=508873238,508866960	
Port Closures		WB Service Feeder Pt. 1	https://www.waze.com/wdhor/? env-usabion73.8644%biz+40.76974&s=3263764&zoom=6&segments=508873063,507998993,507898990	
		W8 Service Feeder Pt. 2	https://www.wa2e.com/wdfbs/? env-usa&ion73.8680*&iat=45.77028&s=3263764&200m=7&segments=67065866,508872429,508806627,508	
		W8 GCP Mainline	htps://www.waze.com/editor/? env-usadiun73.864838iat=80.769188a=32637648zeom=48segments=508873164.508778637,508866913	
		EB OCP Orramps	https://www.waze.com/editor? env-usabion73.87314&iut=40.77074&s=3525908&zoom=5&segments=84115345,84115346,82314811	

Training: 40 hours over course of 30 days

<u>Operation:</u> 5 – 15 hours per week Info Maintenance:

.5 – 1.5 hours per week

+ \$20/ month for Atlassian





Specifics – Map Maintenance





Training:

40 hours over

course of 30 days



Operation:		
1 –	10 hours per week	

Pages		Brendas Kaplan Sup 34, 1217		
Airport Closures Closure Permalinks to Create	Road Asset Name	Waze Permaink		
Coethals Bridge Closures	Buttenhook B	https://www.waze.com/editor/?env=usa&ion=-73.86918&iat=40.77194&s=3265764&coon=6&segments=57840616		
Hudson River Crossing Closures	Exit 6	https://www.waze.com/editor?env=usa&ion=-73.86998&iat=40.77164&s=3525009&zoom=6&segments=508778155		
Misc. Closures Steel Erection Closures	WB Service Road	https://www.waze.com/editor/? env-usabion73.855566iat=40.7596645s=32537648zoom=68segments=505873239,508855560		
Port Closures	WB Service Feeder Pt. 1	https://www.wata.com/indiar/f env-usakion73.8544/Sata-45.70074&s-3263754&suom-6&segments-508873063,507898993,507898990		
	WB Service Feeder Pt. 2	https://www.waza.com/editor/? etw-usakion=-73.86657&izt=43.77029&s=3263764&zoon=7&segments=670658665,508672428,508806627,5080666		
	W8 GCP Mainline	https://www.waze.com/editor/? env-usabiun73.86483&iat=40.76978&s-3263764&zoom=4&segments=508873154,508778637,508868913		
	EB OCP Orvamps	https://www.waze.com/editor? env-usabion73.873148/at-40.77074&s-3525906&zcom-5&segments=64115345,64115346,82314611		

Steel Erection Closure

Info Maintenance:

.5 – 1.5 hours per week

+ \$20/ month for Atlassian



Waze: Communicate w/ Customers to Set Expectations and Improve Experience







Specifics – Navigation + Comm: Harlem River Drive → GWB







Specifics - Navigation: Harlem River Drive → GWB










Specifics - Navigation: Harlem River Drive → GWB







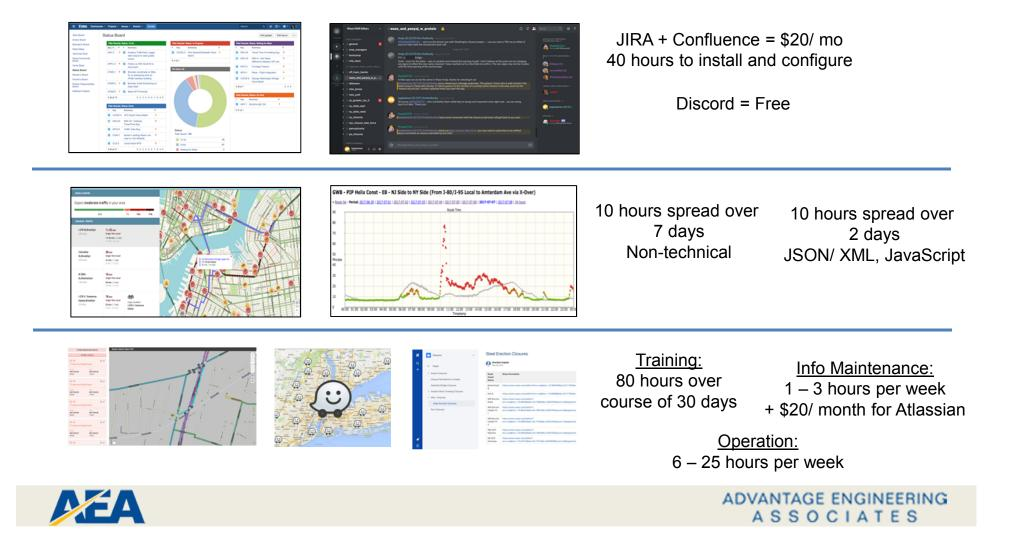
- Plot Waze issues
- Track long term travel time
- Explore travel time/ incident relationship
- Keep track of map updates



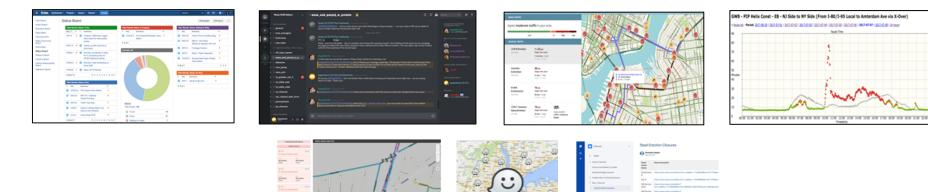


Wi-Fi





Initial Investment:	Operation:
160 hours for setup, config, training	5.5 - 16.5 hrs per week + \$20/ month



\$20,000 spent over course of 1 month delivers capabilities which are operated at a cost of roughly \$1,500 per month. Total cost of build + operate for one year = \$36,500. Round up to \$50k for buffer + extra tools if desired.





AÉA